	COL	-	ITY OF MEMP		
ONE ORIGINAL	COUN	CIL A	GENDA CHEC	K OFF SHEET	Planning & Davelonment
ONLY STAPLED					Planning & Development DIVISION
TO DOCUMENTS	Planning & Z	oning	COMMITTEE:	<u>3 August 2021</u>	
		PUBL	IC SESSION:	<i>DATE</i> <u>3 August 2021</u>	
ITEM ( <i>CHECK ONE</i> )				DATE	
ORDINANCE	CONDEMNATIO			Γ ACCEPTANCE	
X RESOLUTIONOTHER:	GRANT APPLIC	CATION	REQUE	ST FOR PUBLIC H	IEARING
ITEM DESCRIPTION:					cial development
CASE NUMBER:	A resolution approving a special use permit for a planned commercial development PD 21-15				
DEVELOPMENT:	Broad Avenue Plaza Planned Development				
LOCATION:	2977 Broad Avenue		I		
COUNCIL DISTRICTS:	District 5 and Super I	District 9	9		
OWNER:	MVS Real Estate Mi				
APPLICANT:	Spire Enterprises	,			
REPRESENTATIVE:	John Behnke				
EXISTING ZONING:	Residential – 6 and C	ommerc	vial Mixed Use – 1		
REQUEST:	-				
AREA:	Special use permit for a planned commercial development 1.6 acres				
RECOMMENDATION:	The Division of Planning and Development recommended: <b><i>Rejection</i></b>				
	The Land Use Contro				Approval with outline plan conditions
RECOMMENDED COUN	CIL ACTION: Public	<mark>c Heari</mark> i	ng Not Required		
<b>PRIOR ACTION ON ITEM</b>				OVED (2) DENIE	D
(1) 10 June 2021		APPROVAL - (1) APPROVED (2) DENIED DATE			
(1) Land Use Control Board		ORGANIZATION - (1) BOARD / COMMISSION (2) GOV'T. ENTITY (3) COUNCIL COMMITTEE			
			• •		
FUNDING: (2)		REQUIRES CITY EXPENDITURE - (1) YES (2) NO AMOUNT OF EXPENDITURE			
\$					
<u>\$</u> SOURCE AND AMOUNT O	OF FUNDS	REVE	NUE TO BE REC	EIVED	
\$			ATING BUDGET	,	
<u>\$</u> \$			ROJECT # RAL/STATE/OTH	IER	
ADMINISTRATIVE APPROVAL:			DATE	POSITION	
			<u></u>	MUNICIPAL PI	ANNER
				DEPUTY ADM	
				ZONING ADMI	
					INT APPROVAL)
				COMPTROLLE	R
				FINANCE DIRE	ECTOR
				CITY ATTORN	EY
				CHIEF ADMIN	ISTRATIVE OFFICER
				COMMITTEE O	



## Memphis City Council Summary Sheet

## PD 21-15

Resolution approving a special use permit for a planned commercial development:

- This item is a resolution approving a special use permit for a planned commercial development with outline plan conditions;
- The development would include gas pumps;
- The Division of Planning & Development sponsors this resolution at the request of the Owner: MVS Real Estate Mid Town, LLC; Applicant: Spire Enterprises; and Representative: John Behnke; and
- This resolution, if approved, would supersede the existing zoning of this property.

## **RESOLUTION APPROVING A SPECIAL USE PERMIT FOR A PLANNED COMMERCIAL DEVELOPMENT AT 2977 BROAD AVE., KNOWN AS CASE NUMBER PD 21-15.**

WHEREAS, Chapter 9.6 of the Memphis and Shelby County Unified Development Code, being a section of the Joint Ordinance Resolution No. 5367, dated August 10, 2010, authorizes the Council of the City of Memphis to grant a special use permit for a planned development to achieve certain objectives in the various zoning districts; and

**WHEREAS,** Spire Enterprises filed an application with the Memphis and Shelby County Division of Planning and Development for a special use permit for a planned commercial development; and

WHEREAS, the Division of Planning and Development has received and reviewed the application in accordance with procedures, objectives and standards for planned commercial developments as set forth in Chapter 9.6 with regard to the proposed development's impacts upon surrounding properties, availability of public facilities, both external and internal circulation, land use compatibility, and compatibility of the design and amenities with the public interest; and has submitted its findings and recommendation, including recommended outline plan conditions, concerning the above considerations to the Memphis and Shelby County Land Use Control Board; and

WHEREAS, a public hearing in relation thereto was held before the Memphis and Shelby County Land Use Control Board on June 10, 2021, and said Board has submitted its recommendation, including recommended outline plan conditions, concerning the above application to the Council of the City of Memphis; and

WHEREAS, the Council of the City of Memphis has reviewed the aforementioned application pursuant to Tennessee Code Annotated Section 13-4-202(B)(2)(B)(iii) and has determined that said development is consistent with the Memphis 3.0 General Plan; and

WHEREAS, the Council of the City of Memphis has reviewed the recommendation of the Land Use Control Board and the report and recommendation of the Division of Planning and Development and has determined that said development meets the objectives, standards, and criteria for a special use permit for a planned commercial development.

NOW, THEREFORE, BE IT RESOLVED, BY THE COUNCIL OF THE CITY OF MEMPHIS, that, pursuant to Chapter 9.6 of the Memphis and Shelby County Unified Development Code, a special use permit for a planned commercial development is hereby granted in accordance with the attached outline plan conditions.

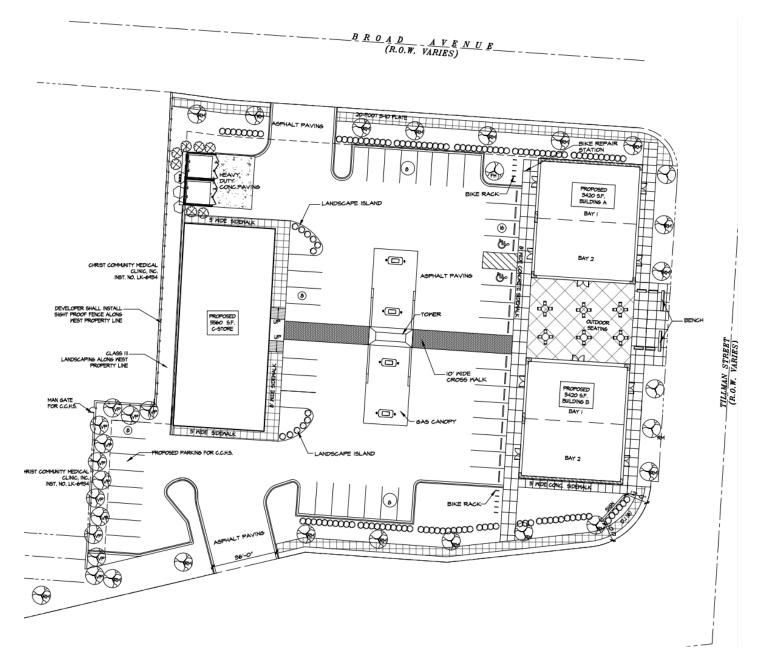
**BE IT FURTHER RESOLVED,** this resolution exempts this property from the gas station moratorium approved by the Council of the City of Memphis on March 16, 2021.

**BE IT FURTHER RESOLVED,** that the requirements of the aforementioned chapter of the Unified Development Code shall be deemed to have been complied with; that the outline plan shall bind the applicant, owner, mortgagee, if any, and the Council with respect to the contents of said plan; and the applicant and/or owner may file a final plan in accordance with said outline plan and the provisions of Section 9.6.11 of the Unified Development Code.

## **OUTLINE PLAN CONDITIONS**

- I. Permitted Uses, Building Envelope Standards, and General Development Standards
  - A. As if zoned Commercial Mixed Use -2, with the following exceptions:
    - i. The maximum height shall be 48 feet.
    - ii. A Class III landscape buffer shall be installed along the western property line.
    - iii. No outdoor display, storage, or sales shall be permitted, with the exception of gas sales.
    - iv. No window signs or plastic signs shall be permitted.
    - v. All facades that front Tillman shall have a minimum transparency of 70% as measured between 3 and 8 feet from the finished walk. Side facades shall have a minimum transparency of 30% as measured between 3 and 8 feet from the finished walk. Rear facades shall not have a transparency requirement.
    - vi. All facades shall be of masonry construction, unless otherwise approved by the Zoning Administrator. Artificial architectural features such as faux windows shall not be permitted. Plastic awnings shall not be permitted.
- II. Site Design
  - A. The convenience store shall be to the west of the gas canopy. Other retail shall be to the east of the gas canopy. Robust pedestrian facilities constructed of unique pavers or a similar material shall connect the western and eastern retail areas to each other as well as to public sidewalks, bicycle parking, etc. Such facilities should incorporate a thoughtfully-designed, covered or uncovered pedestrian area between the eastern retail bays that may double as a quasi-public space and center entryway. Special consideration shall be given to the coordination, placement, and screening of utilities.
  - B. All primary entrances and facades shall front Tillman. Secondary customer entrances that front the north or south may be permitted. However, customer entrances shall not be permitted to front the west; such rear entrances may be permitted as service entrances.
    - i. If within the eastern retail area a retail bay is not within 20 feet of the Tillman facade, staff may permit primary entrances that do not front the east.
  - C. Access points shall be offset to discourage cut-through traffic.
  - D. A bicycle repair stand and air pump, specifications of which shall be approved administratively, shall be installed for public use.
  - E. Final site design shall be subject to administrative approval.
- III. Final Plan
  - A. A traffic impact study and traffic signal warrant analysis shall be conducted. If warranted, a traffic signal at the intersection of Broad and Tillman shall be designed and installed by the applicant. Such design shall address the Hampline bicycle corridor.
  - B. Approval by the City Engineer may be required.
  - C. If adjacent Autumn Ave. right-of-way is closed, that land may be incorporated into this planned development subject to administrative approval.

### **CONCEPTUAL SITE PLAN**



ATTEST:

- CC: Division of Planning and Development
  - Land Use and Development Services
  - Construction Enforcement

## LAND USE CONTROL BOARD RECOMMENDATION

At its regular meeting on *Thursday 10 June 2021*, the Memphis and Shelby County Land Use Control Board held a public hearing on the following application:

CASE NUMBER:	PD 21-15
DEVELOPMENT:	Broad Avenue Plaza Planned Development
LOCATION:	2977 Broad Ave.
COUNCIL DISTRICT(S):	District 5 and Super District 9
OWNER:	MVS Real Estate Mid Town, LLC
APPLICANT:	Spire Enterprises
REPRESENTATIVE:	John Behnke
REQUEST:	Special use permit for a planned commercial development
EXISTING ZONING:	Residential – 6 and Commercial Mixed Use – 1
AREA:	1.6 acres

### The following spoke in support of the application: John Behnke

### The following spoke in opposition the application: None

The Land Use Control Board reviewed the application and the staff report. A motion was made and seconded to recommend approval with outline plan conditions. Those conditions are attached.

The motion *passed*.

## LUCB'S RECOMMENDED OUTLINE PLAN CONDITIONS

- I. Permitted Uses, Building Envelope Standards, and General Development Standards
  - A. As if zoned Commercial Mixed Use 2, with the following exceptions:
    - i. The maximum height shall be 48 feet.
    - ii. A Class III landscape buffer shall be installed along the western property line.
    - iii. No outdoor display, storage, or sales shall be permitted, with the exception of gas sales.
    - iv. No window signs or plastic signs shall be permitted.
    - v. All facades that front Tillman shall have a minimum transparency of 70% as measured between 3 and 8 feet from the finished walk. Side facades shall have a minimum transparency of 30% as measured between 3 and 8 feet from the finished walk. Rear facades shall not have a transparency requirement.
    - vi. All facades shall be of masonry construction, unless otherwise approved by the Zoning Administrator. Artificial architectural features such as faux windows shall not be permitted. Plastic awnings shall not be permitted.

## II. Site Design

- A. The convenience store shall be to the west of the gas canopy. Other retail shall be to the east of the gas canopy. Robust pedestrian facilities constructed of unique pavers or a similar material shall connect the western and eastern retail areas to each other – as well as to public sidewalks, bicycle parking, etc. Such facilities should incorporate a thoughtfully-designed, covered or uncovered pedestrian area between the eastern retail bays that may double as a quasi-public space and center entryway. Special consideration shall be given to the coordination, placement, and screening of utilities.
- B. All primary entrances and facades shall front Tillman. Secondary customer entrances that front the north or south may be permitted. However, customer entrances shall not be permitted to front the west; such rear entrances may be permitted as service entrances.
  - i. If within the eastern retail area a retail bay is not within 20 feet of the Tillman facade, staff may permit primary entrances that do not front the east.
- C. Access points shall be offset to discourage cut-through traffic.
- D. A bicycle repair stand and air pump, specifications of which shall be approved administratively, shall be installed for public use.
- E. Final site design shall be subject to administrative approval.
- III. Final Plan
  - A. A traffic impact study and traffic signal warrant analysis shall be conducted. If warranted, a traffic signal at the intersection of Broad and Tillman shall be designed and installed by the applicant. Such design shall address the Hampline bicycle corridor.
  - B. Approval by the City Engineer may be required.
  - C. If adjacent Autumn Ave. right-of-way is closed, that land may be incorporated into this planned development subject to administrative approval.



#### AGENDA ITEM: 12

CASE NUMBER:	PD 21-15	L.U.C.B. MEETING:	10 June 2021
DEVELOPMENT:	Broad Avenue Plaza Planned Deve	lopment	
LOCATION:	2977 Broad Avenue		
COUNCIL DISTRICT:	District 5 and Super District 9		
OWNER:	MVS Real Estate Mid Town, LLC		
APPLICANT:	Spire Enterprises		
REPRESENTATIVE:	John Behnke		
REQUEST:	Special use permit for a planned co	ommercial developm	ient
AREA:	1.6 acres		
EXISTING ZONING:	Residential – 6 and Commercial M	ixed Use – 1	

## CONCLUSIONS (p. 21)

- Spire Enterprises has requested a special use permit for a planned commercial development with gas pumps.
- The site is split-zoned between Residential 6 (R-6) and Commercial Mixed Use 1 (CMU-1). The south third, along Sam Cooper, is zoned R-6, whereas the northern two thirds, along Broad, are zoned CMU-1. The site is also partially overlaid with a 2015 planned development that ties the land, including some residentially-zoned sections, to CMU-1 zoning. No outline or final plan was ever recorded, and that approval is set to expire in December 2021. The present request concerns a greater area than the 2015 approval. For this reason, it is considered a new planned development, rather than an amendment.
- In February 2021, the Memphis City Council and Shelby County Board of Commissioners approved a zoning text amendment that restricted gas pumps in the CMU-1 district. Today, no gas pumps are permitted by right in the CMU-1 district; any proposed gas pumps in that district require legislative approval.
- The purpose of this zoning text amendment was: 1) to bring the CMU-1 district's permitted uses closer in line with its intent as a neighborhoodoriented zone in which "auto-oriented uses are not appropriate;" and 2) to address Memphis's high rate of gas stations per capita as compared to other Shelby County municipalities and other sister cities. In addition, there is presently a City-wide moratorium on new gas pumps to allow the Council time to study this latter matter.
- The subject site is less than 30 feet from single-family houses within a single-family residential zoning district to its west. It also adjacent to an
  existing convenience store with gas sales on the north side of Broad. Additionally, it is cater-corner to a retail center emphasizing community
  economic development owned by the public nonprofit Economic Development Growth Engine to the southeast. On the south side of Sam Cooper
  is the newly-built, Black-led Collage Dance Collective ballet house. Contemporary commercial development includes the nearby Hampline
  Brewery, opened in early 2021.
- The just-completed Hampline, part of the City's signature bicycle corridor, wraps around the site's Broad and Tillman frontages. Increased traffic associated with gas sales may jeopardize bicyclist safety.
- Given recent policy changes regarding gas sales in the CMU-1 district, the site's adjacency to both single-family houses and existing gas pumps, the character of recent development activity in the area, and the site's location on the Hampline, staff finds that an up-zoning for the purpose of permitting gas sales does not meet the approval criteria.
- Staff has recommended certain changes to the site design, if approved, to orient the development towards Tillman and the public domain. As
  proposed by the applicant, all entrances face backward into the parking area, while a blank back wall with utilities and service doors fronts
  Tillman.

## CONSISTENCY WITH MEMPHIS 3.0 (pp. 25-27)

Per the Dept. of Comprehensive Planning, this request is *inconsistent* with the Memphis 3.0 Comprehensive Plan.

## **RECOMMENDATION (p. 22)**

Rejection

Street Frontage:	Tillman Street Sam Cooper Boulevard Broad Avenue	(Minor Arterial) (Minor Arterial) (Major Collector)	169 linear feet 388 curvilinear feet 258 linear feet
Zoning Atlas Page:	2035		
Parcel ID:	037039 00009C		
Existing Zoning:	Residential – 6 and Commercial Mixed Use – 1		

#### **NEIGHBORHOOD MEETING**

The required neighborhood meeting was held on-site at 6 p.m. on 26 May 2021.

#### PUBLIC NOTICE

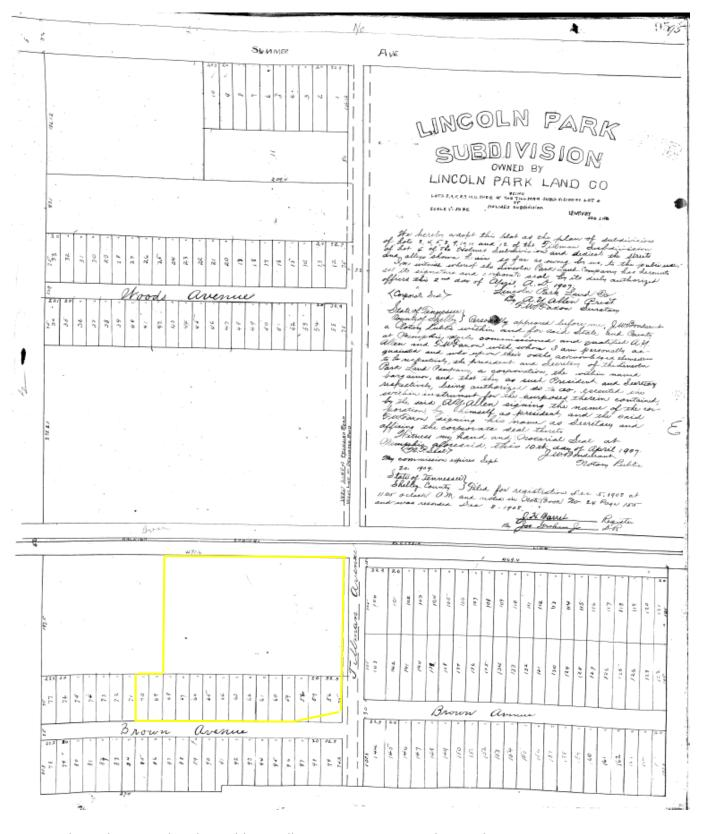
In accordance with Sub-Section 9.3.4A of the Unified Development Code (UDC), a notice of public hearing is required to be mailed and signs posted. A total of 86 notices were mailed on 28 May 2021, and a total of three sign posted at the subject property. The sign affidavit has been added to this report.

#### LOCATION MAP



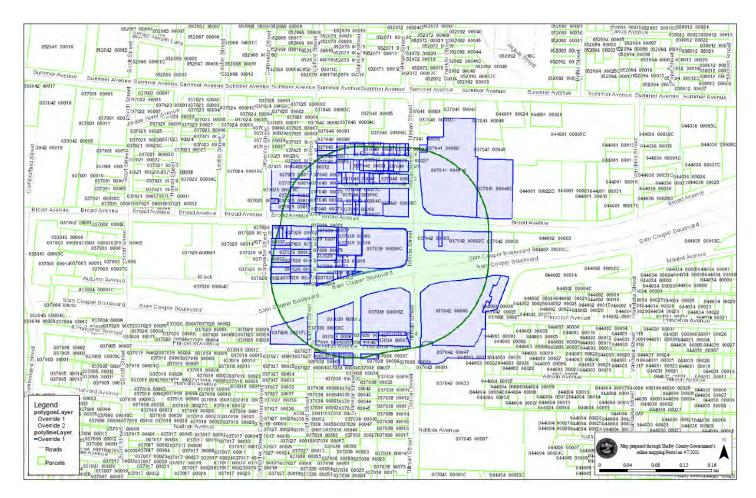
Subject property located in Binghamton

#### **LINCOLN PARK SUBDIVISION (1908)**



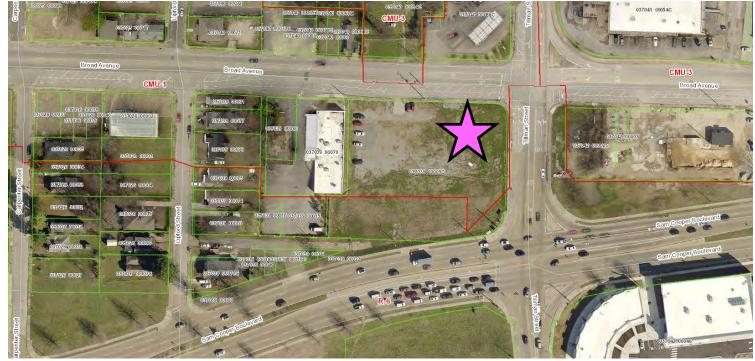
Property boundaries outlined roughly in yellow. No survey was submitted.

#### VICINITY MAP



#### **AERIAL PHOTO WITH ZONING**

## Without planning applications




**Existing Zoning:** Residential – 6 and Commercial Mixed Use – 1

## Surrounding Zoning

North:	Commercial Mixed Use – 1 and Commercial Mixed Use – 3
East:	Commercial Mixed Use – 3
South:	Residential – 6
West:	Residential – 6 and Commercial Mixed Use – 1

## LAND USE MAP



COMMON AREA LAND
 SINGLE-FAMILY
 MULTI-FAMILY
 INSTITUTIONAL
 COMMERCIAL
 OFFICE
 INDUSTRIAL
 PARKING
 RECREATION/OPEN SPACE
 VACANT

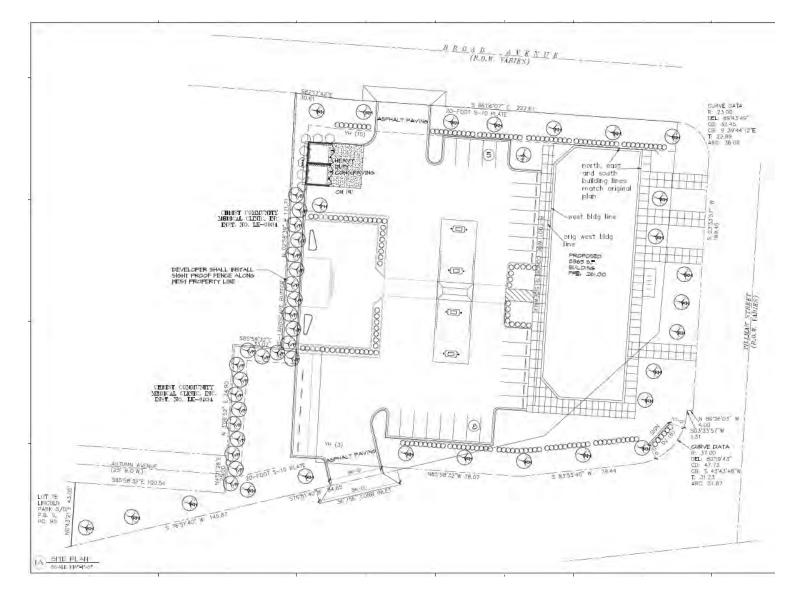
10 June 2021 Page 8

## SITE PHOTO



View of part of site, looking east down Sam Cooper

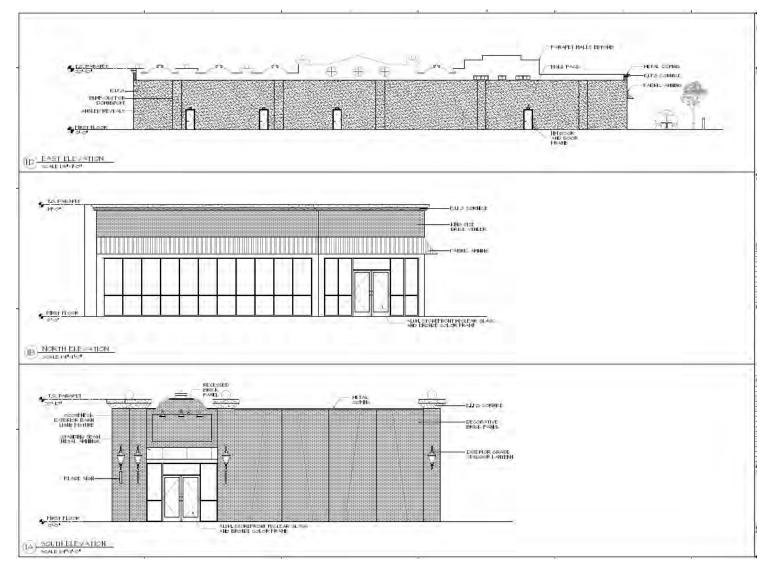
#### **PROPOSED CONCEPTUAL SITE PLAN**

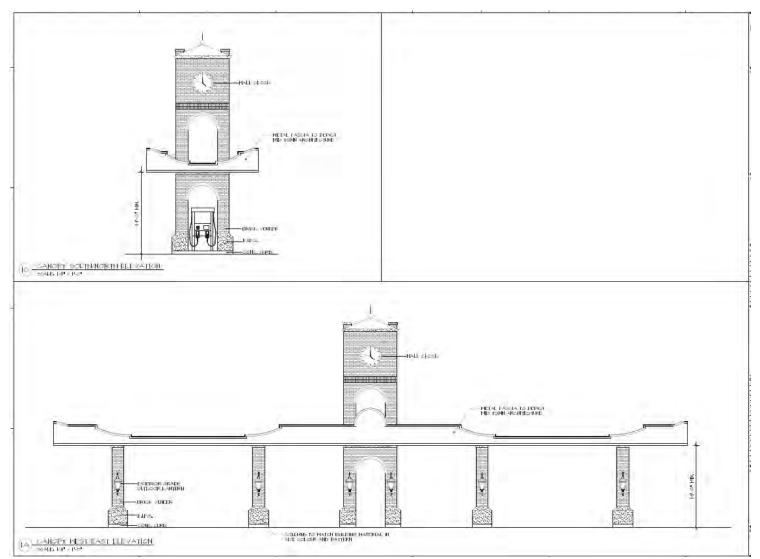


The conceptual design incorporates adjacent right-of-way approved for closure by City Council (*see SAC 20-21*) for access from Sam Cooper; however, conditions of closure have not yet been met. Because the right-of-way is zoned residential, UDC Section 4.4.5 would prohibit its use for driveway purposes unless incorporated into the planned development once closed or otherwise rezoned.

#### **PROPOSED CONCEPTUAL ELEVATIONS**







10 June 2021 Page 13

## PROPOSED CONCEPTUAL RENDERINGS













#### STAFF ANALYSIS

#### <u>Request</u>

The request is for a special use permit for a planned commercial development with gas pumps.

The application form and letter of intent have been added to this report.

#### **Applicability**

Staff *disagrees* that at least one of the objectives as set out in Section 4.10.2 of the Unified Development Code is or will be met.

### 4.10.2 Applicability

The governing bodies may, upon proper application, grant a special use permit for a planned development (see Chapter 9.6) for a tract of any size within the City or for tracts of at least three acres in unincorporated Shelby County to facilitate the use of flexible techniques of land development and site design, by providing relief from district requirements designed for conventional developments, and may establish standards and procedures for planned developments in order to obtain one or more of the following objectives:

- A. Environmental design in the development of land that is of a higher quality than is possible under the regulations otherwise applicable to the property.
- B. Diversification in the uses permitted and variation in the relationship of uses, structures, open space and height of structures in developments intended as cohesive, unified projects.
- C. Functional and beneficial uses of open space areas.
- D. Preservation of natural features of a development site.
- E. Creation of a safe and desirable living environment for residential areas characterized by a unified building and site development program.
- F. Rational and economic development in relation to public services.
- *G.* Efficient and effective traffic circulation, both within and adjacent to the development site, that supports or enhances the approved transportation network.
- *H.* Creation of a variety of housing compatible with surrounding neighborhoods to provide a greater choice of types of environment and living units.
- *I.* Revitalization of established commercial centers of integrated design to order to encourage the rehabilitation of such centers in order to meet current market preferences.
- J. Provision in attractive and appropriate locations for business and manufacturing uses in well-designed buildings and provision of opportunities for employment closer to residence with a reduction in travel time from home to work.
- K. Consistency with the Memphis 3.0 General Plan.

### **General Provisions**

Staff *disagrees* the general provisions as set out in Section 4.10.3 of the Unified Development Code are or will be met.

### 4.10.3 General Provisions

The governing bodies may grant a special use permit for a planned development which modifies the applicable district regulations and other regulations of this development code upon written findings and recommendations of the Land Use Control Board and the Zoning Administrator which shall be forwarded pursuant to provisions contained in this Chapter.

- A. The proposed development will not unduly injure or damage the use, value and enjoyment of surrounding property nor unduly hinder or prevent the development of surrounding property in accordance with the current development policies and plans of the City and County.
- B. An approved water supply, community waste water treatment and disposal, and storm water drainage facilities that are adequate to serve the proposed development have been or will be provided concurrent with the development.
- C. The location and arrangement of the structures, parking areas, walks, lighting and other service facilities shall be compatible with the surrounding land uses, and any part of the proposed development not used for structures, parking and loading areas or access way shall be landscaped or otherwise improved except where natural features are such as to justify preservation.
- D. Any modification of the district standards that would otherwise be applicable to the site are warranted by the design of the outline plan and the amenities incorporated therein, and are not inconsistent with the public interest.
- *E.* Homeowners' associations or some other responsible party shall be required to maintain any and all common open space and/or common elements.
- *F.* Lots of record are created with the recording of a planned development final plan.

## **Commercial or Industrial Criteria**

Staff *agrees* the additional planned commercial or industrial development criteria as set out in Section 4.10.5 of the Unified Development Code are or will be met.

## 4.10.5 Planned Commercial or Industrial Developments

Approval of a planned commercial or industrial development may be issued by the governing bodies for buildings or premises to be used for the retail sale of merchandise and services, parking areas, office buildings, hotels and motels and similar facilities ordinarily accepted as commercial center uses and those industrial uses which can be reasonably be expected to function in a compatible manner with the other permitted uses in the area. In addition to the applicable standards and criteria set forth in Section 4.10.3, planned commercial or industrial developments shall comply with the following standards:

A. Screening

When commercial or industrial structures or uses in a planned commercial or industrial development abut a residential district or permitted residential buildings in the same development, screening may be required by the governing bodies.

B. Display of Merchandise

All business, manufacturing and processing shall be conducted, and all merchandise and materials shall be displayed and stored, within a completely enclosed building or within an open area which is completely screened from the view of adjacent properties and public rights-of-way, provided, however, that when an automobile service station or gasoline sales are permitted in a planned commercial development, gasoline may be sold from pumps outside of a structure.

C. Accessibility

The site shall be accessible from the proposed street network in the vicinity which will be adequate to carry the anticipated traffic of the proposed development. The streets and driveways on the site of the proposed development shall be adequate to serve the enterprises located in the proposed development.

D. Landscaping

Landscaping shall be required to provide screening of objectionable views of uses and the reduction of noise. High-rise buildings shall be located within the development in such a way as to minimize any

adverse impact on adjoining low-rise buildings.

#### Approval Criteria

Staff *disagrees* the special use permit approval criteria as set out in Section 9.6.9 of the Unified Development Code are being met.

#### 9.6.9 Approval Criteria

No special use permit or planned development shall be approved unless the following findings are made concerning the application:

- A. The project will not have a substantial or undue adverse effect upon adjacent property, the character of the neighborhood, traffic conditions, parking, utility facilities and other matters affecting the public health, safety, and general welfare.
- B. The project will be constructed, arranged and operated so as to be compatible with the immediate vicinity and not interfere with the development and use of adjacent property in accordance with the applicable district regulations.
- C. The project will be served adequately by essential public facilities and services such as streets, parking, drainage, refuse disposal, fire protection and emergency services, water and sewers; or that the applicant will provide adequately for such services.
- D. The project will not result in the destruction, loss or damage of any feature determined by the governing bodies to be of significant natural, scenic or historic importance.
- *E.* The project complies with all additional standards imposed on it by any particular provisions authorizing such use.
- F. The request will not adversely affect any plans to be considered (see Chapter 1.9), or violate the character of existing standards for development of the adjacent properties.
- G. The governing bodies may impose conditions to minimize adverse effects on the neighborhood or on public facilities, and to insure compatibility of the proposed development with surrounding properties, uses, and the purpose and intent of this development code.
- H. Any decision to deny a special use permit request to place, construct, or modify personal wireless service facilities shall be in writing and supported by substantial evidence contained in a written record, per the Telecommunications Act of 1996, 47 USC 332(c)(7)(B)(iii). The review body may not take into account any environmental or health concerns.

#### **Site Description**

The subject site, within the Lincoln Park Subdivision, has an area of approximately 1.6 acres. It has three frontages: 169 feet on Tillman, a minor arterial; 388 feet on Sam Cooper, a minor arterial; and 258 feet on Broad, a major collector. The site is vacant.


#### Site Zoning History

In 2010, the Memphis City Council approved UV 10-7, a use variance for a farmers market on part of this site. In 2015, Council approved PD 15-318, a special use permit for a planned development of a veterinary clinic. No outline plan was ever recorded, although – because one was filed for review – the Council approval does not expire until December 2021. In 2021, Council approved the closure of part of the adjacent Autumn Ave. right-of-way. That land has been included in the plans of the present proposal, although the right-of-way has not yet been closed.

#### Plan Review

A full plan review will take place during final plan review, if approved.

## **Staff Inspiration Photo**



A pedestrian area in New Orleans mediates retail access from both the rear parking area and street sidewalk, provides a quasi-public space and restaurant seating, and acts as a mental entryway.

#### **Conclusions**

10 June 2021 Page 21

Spire Enterprises has requested a special use permit for a planned commercial development with gas pumps.

The site is split-zoned between Residential – 6 (R-6) and Commercial Mixed Use – 1 (CMU-1). The south third, along Sam Cooper, is zoned R-6, whereas the northern two thirds, along Broad, are zoned CMU-1. The site is also partially overlaid with a 2015 planned development that ties the land, including some residentially-zoned sections, to CMU-1 zoning. No outline or final plan was ever recorded, and that approval is set to expire in December 2021. The present request concerns a greater area than the 2015 approval. For this reason, it is considered a new planned development, rather than an amendment.

In February 2021, the Memphis City Council and Shelby County Board of Commissioners approved a zoning text amendment that restricted gas pumps in the CMU-1 district. Today, no gas pumps are permitted by right in the CMU-1 district; any proposed gas pumps in that district require legislative approval.

The purpose of this zoning text amendment was: 1) to bring the CMU-1 district's permitted uses closer in line with its intent as a neighborhood-oriented zone in which "auto-oriented uses are not appropriate;" and 2) to address Memphis's high rate of gas stations per capita as compared to other Shelby County municipalities and other sister cities. In addition, there is presently a City-wide moratorium on new gas pumps to allow the Council time to study this latter matter.

The subject site is less than 30 feet from single-family houses within a single-family residential zoning district to its west. It also adjacent to an existing convenience store with gas sales on the north side of Broad. Additionally, it is cater-corner to a retail center emphasizing community economic development owned by the public nonprofit Economic Development Growth Engine to the southeast. On the south side of Sam Cooper is the newly-built, Black-led Collage Dance Collective ballet house. Contemporary commercial development includes the nearby Hampline Brewery, opened in early 2021.

The just-completed Hampline, part of the City's signature bicycle corridor, wraps around the site's Broad and Tillman frontages. Increased traffic associated with gas sales may jeopardize bicyclist safety.

Given recent policy changes regarding gas sales in the CMU-1 district, the site's adjacency to both single-family houses and existing gas pumps, the character of recent development activity in the area, and the site's location on the Hampline, staff finds that an up-zoning for the purpose of permitting gas sales does not meet the approval criteria.

Staff has recommended certain changes to the site design, if approved, to orient the development towards Tillman and the public domain. As proposed by the applicant, all entrances face backward into the parking area, while a blank back wall with utilities and service doors fronts Tillman.

#### RECOMMENDATION

Staff recommends *rejection*.

However, if approved, staff recommends the following outline plan conditions:

- I. Permitted Uses, Building Envelope Standards, and General Development Standards
  - A. As if zoned Commercial Mixed Use 2, with the following exceptions:
    - i. The maximum height shall be 48 feet.
    - ii. A Class III landscape buffer shall be installed along the western property line.
    - iii. No outdoor display, storage, or sales shall be permitted, with the exception of gas sales.
    - iv. No window signs or plastic signs shall be permitted.
    - v. All facades that front Tillman shall have a minimum transparency of 70% as measured between 3 and 8 feet from the finished walk. Side facades shall have a minimum transparency of 30% as measured between 3 and 8 feet from the finished walk. Rear facades shall not have a transparency requirement.
    - vi. All facades shall be of masonry construction, unless otherwise approved by the Zoning Administrator. Artificial architectural features such as faux windows shall not be permitted. Plastic awnings shall not be permitted.
- II. Site Design
  - A. The convenience store shall be to the west of the gas canopy. Other retail shall be to the east of the gas canopy. Robust pedestrian facilities constructed of unique pavers or a similar material shall connect the western and eastern retail areas to each other as well as to public sidewalks, bicycle parking, etc. Such facilities should incorporate a thoughtfully-designed, covered or uncovered pedestrian area between the eastern retail bays that may double as a quasi-public space and center entryway. Special consideration shall be given to the coordination, placement, and screening of utilities.
  - B. All primary entrances and facades shall front Tillman. Secondary customer entrances that front the north or south may be permitted. However, customer entrances shall not be permitted to front the west; such rear entrances may be permitted as service entrances.
    - i. If within the eastern retail area a retail bay is not within 20 feet of the Tillman facade, staff may permit primary entrances that do not front the east.
  - C. Access points shall be offset to discourage cut-through traffic.
  - D. A bicycle repair stand and air pump, specifications of which shall be approved administratively, shall be installed for public use.
  - E. Final site design shall be subject to administrative approval.
- III. Final Plan
  - A. A traffic impact study and traffic signal warrant analysis shall be conducted. If warranted, a traffic signal at the intersection of Broad and Tillman shall be designed and installed by the applicant. Such design shall address the Hampline bicycle corridor.
  - B. Approval by the City Engineer may be required.
  - C. If adjacent Autumn Ave. right-of-way is closed, that land may be incorporated into this planned development subject to administrative approval.

#### **DEPARTMENTAL COMMENTS**

The following comments were provided by agencies to which this application was referred:

#### **City Engineer:**

1. Standard Subdivision Contract or Street Cut Permit as required in Section 5.5.5 of the Unified Development Code.

#### Sewers:

- 2. City sanitary sewers are available to serve this development.
- 3. All sewer connections must be designed and installed by the developer. This service is no longer offered by the Public Works Division.

#### Roads:

- 4. The Developer shall be responsible for the repair and/or replacement of all existing curb and gutter along the frontage of this site as necessary.
- 5. All existing sidewalks and curb openings along the frontage of this site shall be inspected for ADA compliance. The developer shall be responsible for any reconstruction or repair necessary to meet City standards.
- 6. The existing raised median opening for the cycle track on Broad Avenue does not appear to match the proposed curb cut. The median opening shall be reconstructed along with the installation of the necessary pavement markings, signage, and delineators.
- 7. The existing median opening on Tillman shall be closed by extending the median and filling in the break.
- 8. Sidewalks shall be installed along all street frontages.
- 9. Dedicate a chord from end of property line radius to end of property line radius at the corner of Tillman Street at Sam Cooper for the establishment of a Traffic Signal Easement.

#### **Traffic Control Provisions:**

- 10. The developer shall provide a traffic control plan to the city engineer that shows the phasing for each street frontage during demolition and construction of curb gutter and sidewalk. Upon completion of sidewalk and curb and gutter improvements, a minimum 5 foot wide pedestrian pathway shall be provided throughout the remainder of the project. In the event that the existing right of way width does not allow for a 5 foot clear pedestrian path, an exception may be considered.
- 11. Any closure of the right of way shall be time limited to the active demolition and construction of sidewalks and curb and gutter. Continuous unwarranted closure of the right of way shall not be allowed for the duration of the project. The developer shall provide on the traffic control plan, the time needed per phase to complete that portion of the work. Time limits will begin on the day of closure and will be monitored by the Engineering construction inspectors on the job.

12. The developer's engineer shall submit a Trip Generation Report that documents the proposed land use, scope and anticipated traffic demand associated with the proposed development. A detailed Traffic Impact Study will be required when the accepted Trip Generation Report indicates that the number for projected trips meets or exceeds the criteria listed in Section 210-Traffic Impact Policy for Land Development of the City of Memphis Division of Engineering Design and Policy Review Manual. Any required Traffic Impact Study will need to be formally approved by the City of Memphis, Traffic Engineering Department.

#### Curb Cuts/Access:

- 13. The City Engineer shall approve the design, number and location of curb cuts.
- 14. Any existing nonconforming curb cuts shall be modified to meet current City Standards or closed with curb, gutter and sidewalk.

#### Drainage:

- 15. A grading and drainage plan for the site shall be submitted to the City Engineer for review and approval prior to recording of the final plat.
- 16. Drainage improvements, including possible on-site detention, shall be provided under a Standard Subdivision contract in accordance with Unified Development Code and the City of Memphis/Shelby County Storm Water Management Manual.
- 17. Drainage data for assessment of on-site detention requirements shall be submitted to the City Engineer.
- 18. The following note shall be placed on the final plat of any development requiring on-site storm water detention facilities: The areas denoted by "Reserved for Storm Water Detention" shall not be used as a building site or filled without first obtaining written permission from the City and/or County Engineer. The storm water detention systems located in these areas, except for those parts located in a public drainage easement, shall be owned and maintained by the property owner and/or property owners' association. Such maintenance shall be performed so as to ensure that the system operates in accordance with the approved plan on file in the City and/or County Engineer's Office. Such maintenance shall include, but not be limited to removal of sedimentation, fallen objects, debris and trash, mowing, outlet cleaning, and repair of drainage structures.
- 19. The developer should be aware of his obligation under 40 CFR 122.26(b)(14) and TCA 69-3-101 et. seq. to submit a Notice of Intent (NOI) to the Tennessee Division of Water Pollution Control to address the discharge of storm water associated with the clearing and grading activity on this site.

#### Site Plan Notes:

20. The Site Plan lacks basic information such as street curb lines, sidewalk, cycle track medians, etc.

21. Eliminate the multiple extraneous property lines from the Site Plan.

#### **City Fire Division:**

- All design and construction shall comply with the 2015 edition of the International Fire Code (as locally amended) and referenced standards.
- Fire apparatus access shall comply with section 503. Where security gates are installed that affect required fire apparatus access roads, they shall comply with section 503.6 (as amended).
- Fire protection water supplies (including fire hydrants) shall comply with section 507.
- Where fire apparatus access roads or a water supply for fire protection are required to be installed, such
  protection shall be installed and made serviceable prior to and during the time of construction except
  when approved alternate methods of protection are provided.
- A detailed plans review will be conducted by the Memphis Fire Prevention Bureau upon receipt of complete construction documents. Plans shall be submitted to the Shelby County Office of Code Enforcement.

### Dept. of Comprehensive Planning:

Land Use Designation (see page 80 for details): Anchor Neighborhood- Mix of Building Types (AN-M)

## Based on the future land use and degree of change map the proposal <u>IS CONSISTENT</u> with the Memphis 3.0 Comprehensive Plan.

The following information about the land use designation can be found on pages 76 – 122:

#### 1. FUTURE LAND USE PLANNING MAP



Red polygon indicates the application sites on the Future Land Use Map.

#### 2. Land use description & applicability:

Mix of Building Types Anchor Neighborhoods are a combination of one to three-story house-scale buildings with building scale large home and apartments of up to four stories close to anchors and along corridors. In these neighborhoods is a mix of attached, semi-detached, and detached residential, all located within a 10minute walk from the anchor destination. Any mixed-use is along corridors, allowing shopping destinations to connect between mixed-use and residential neighborhoods.

#### "AN-M" Goals/Objectives:

Preservation, stabilization, and/or intensification of neighborhoods, focusing investment toward areas that support plan goals and objectives, locating housing near services, jobs, transit, building up not out.

#### "AN-M" Form & Location Characteristics:

**ACCELERATE:** Primarily detached, single-family house-scale residences of 1-3 stories in height. Attached, house-scale single-family, duplexes, triplexes and quadplexes of 1-3 stories in height permitted on parcels within 200 feet of an anchor and at intersections where the presence of such housing type currently exists. Building-scale large homes and apartments of 2-4 stories in height permitted on parcels within 100 feet of an anchor; at intersections where the presence of such housing type currently exists at the intersection. Other housing and commercial types along avenues, boulevards and parkways as identified in the Street Types Map where same types exist on one or more adjacent parcels.

The applicant is seeking approval for a planned development with the intention of developing a retail center to include retail bays, a convenience store with a fuel center and a community plaza. The request does not meet the criteria of AN-M, Accelerate because the proposed Planned development is located along SW corner of Tillman and Broad Avenue which are identified as avenue and parkway in the Street Types Map. The same type of uses does not exist on one or more adjacent parcels.

#### 3. Existing, Adjacent Land Use and Zoning

The subject site is surrounded by the following land uses: Single-Family, Office, Parking, Vacant, and Commercial. The subject site is surrounded by the following zoning districts: CMU-1, CMU-3, and R-6. This requested land use is compatible with the adjacent zoning districts because *existing zoning district surrounding the parcels is dissimilar in nature to the requested use*.



#### 4. Degree of Change map



Red polygon denotes the proposed site in Accelerate Degree of Change area.

#### 5. Degree of Change Descriptions

#### Requested parcel is designated as Nurture areas on the degree of change map.

Accelerate areas rely on a mix of primarily private and philanthropic resources along with some public resources to intensify the existing pattern of a place.

#### Actions for Accelerate anchors and anchor neighborhoods are meant to:

- Improve public realm and infrastructure
- Improve multi-modal transportation options
- Speed up development activity
- Increase density
- Increase mix of uses
- Promote and protect affordable housing

#### Ways to Accelerate:

- Increase building height
- Allow greater mix of uses
- Attract retail and service uses that cater to larger-scale markets
- Reduce building setbacks or establish build-to lines
- Construct new streets or pathways to increase connectivity within large sites
- Consolidate smaller lots into larger parcels that are more attractive for development
- Consider tax increment financing (TIF)
- districts
- Improve or create parks and civic assets
- Promote pedestrian-oriented infill development
- Reduce surface parking in favor of structured parking and parking demand management options

The proposed application is incongruent with the degree of change designation as it does not address the public realm or promote pedestrian-oriented infill development. Based on the information provided, the proposal <u>IS INCONSISTENT</u> with the Memphis 3.0 Comprehensive Plan.

Summary Compiled by: Faria Urmy, Comprehensive Planning.

City Real Estate:	No comments received.
County Health Department:	No comments received.
Shelby County Schools:	No comments received.
Memphis Light, Gas and Water:	No comments received.
Dept. of Sustainability and Resilience:	No comments received.
Dept. of Construction Enforcement:	No comments received.

#### **APPLICATION FORM**

10 June 2021 Page 29

1



# Memphis and Shelby County Office of Planning and Development CITY HALL 125 NORTH MAIN STREET-SUITE 468 MEMPHIS, TENNESSEE 38103-2084 (901) 576-6601

#### APPLICATION FOR PLANNED DEVELOPMENT APPROVAL (OUTLINE PLAN APPROVAL/OUTLINE PLAN AMENDMENT)

Date: April 8th, 2021	tte: April 8th, 2021 Case #: P				
	PLEASE TYPE	OR PRINT			
Name of Development: Broad Avenu	e Plaza				
Property Owner of Record: MVS R	eal Estate Mid Town LLC	Ph	onë #:		
Mailing Address: 555 Trinty Creek C	ove	City/State: Cordona/	TN Zip 38018		
Property Owner E-Mail Address:					
Applicant: Spire Enterprises		Pl	Phone # 901-494-1559		
Mailing Address: P.O. Box 77085	City/State: Memphis/	TN Zip 38177			
Applicant E- Mail Address: realest	ate@johnbehnke.us	Sector Sector			
Representative: John Bennke		Ph	one #: 901-494-1559		
Mailing Address: P.O. Box 770065		City/State: Memphis/	TN Zip 38177		
Representative E-Mail Address:	ealestate@johnbehnke.us				
Engineer/Surveyor: David Bray, P.E.	The Bray Firm	Ph	one # 901-383-8668		
Mailing Address: 2950 Stage Plaza NC	City/State: Bartlett/TH	N Zip 38134			
Engineer/Surveyor E-Mail Addres	S: dgbray@comcast.net		per ma		
Street Address Location: 2977 Broa	d Avenue, Memphis, TN 38112-295	57			
Distance to nearest intersecting st	eet: property located at the corr	ner of Sam Cooper Blvd/Broad A	wenue & Tillman Road		
Area in Acres:	Parcel 1	Parcel 2	Parcel 3		
Existing Zoning:	commercial				
Existing Use of Property Requested Use of Property	vacant land retail shops/C-store				
Requested Use of Property	retar anopore atore	1			

Medical Overlay District: Per Section 8.2.2D of the UDC, no Planned Developments are permitted in the Medical Overlay District.

Unincorporated Areas: For residential projects in unincorporated Shelby County, please provide the following information:

Number of Residential Units:	N/A	Bedrooms: N/A
Expected Appraised Value per	Unit: N/A	or Total Project: N/A

Staff Report PD 21-15

Amendment(s): Is the applicant applying for an amendment to an existing Planned Development? Yes No ×

The following modifications to existing planned developments are considered amendments: 1) a change to the permitted uses in a planned development, except in situations where a use of a higher classification is proposed to be changed to a use of a lower classification; 2) a modification to conditions that phases the uses, and 3) a conversion of public streets. See Section 9.6.11E(1) of the UDC for further details.

#### 4.10.3 Planned Development General Provisions

The governing bodies may grant a special use permit for a planned development which modifies the applicable district regulations and other regulations of this development code upon written findings and recommendations to the Land Use Control Board and the Planning Director which shall be forwarded pursuant to provisions contained in section 4.10.3:

Please address each sub-section below (Provide additional information on a separate sheet of paper if needed).

 The proposed development will not unduly injure or damage the use, value and enjoyment of surrounding property nor unduly hinder or prevent the development of surrounding property in accordance with the current development policies and plans of the City and County.

The proposed development will not effect the above. The subject site is located at the corner of a high traffic corridor and surrounding properties are already developed. The proposed use is compatible with the other commercial uses nearby and will not negatively impact their use, value or enjoyment.

 An approved water supply, community waste water treatment and disposal, and storm water drainage facilities that are adequate to serve the proposed development have been or will be provided concurrent with the development.

These infrastructure items are already present or will be added concurrent with the development.

- The location and arrangement of the structures, parking areas, walks, lighting and other service facilities shall be compatible with the surrounding land uses... (see UDC sub-section 4.10.3C) The site plan provides for thoughtful arrangement of all design elements to be in harmony surrounding land uses.
- Any modification of the district standards that would otherwise be applicable to the site are warranted by the design of the outline plan and the amenities incorporated therein, and are not inconsistent with the public interest.

The project will comply with the design standards of PD 15-318.

 Homeowners' associations or some other responsible party shall be required to maintain any and all common open space and/or common elements.

The community plaza will have a contact person and/or system for scheduling.

 Lots of records are created with the recording of a planned development final plan. N/A

2

#### REQUIREMENTS PRIOR TO APPLICATION SUBMISSION

PRE-APPLICATION CONFERENCE - Not more than six (6) months nor less than five (5) working days prior to filing an application, the applicant shall arrange for a mandatory pre-application conference with OPD.

Pre-Application Conference held on: Fall 2020 with Mr. Brett Davis

NEIGHBORHOOD MEETING - At least ten (10) days, but not more than 120 days, prior to a hearing before the Land Use Control Board, the applicant shall provide an opportunity to discuss the proposal with representatives from neighborhoods adjacent to the development site (Section 9.3.2).

Neighborhood Meeting Requirement Met: (Yes) or Not Yet (Circle one)

(If yes, documentation must be included with application materials)

SIGN POSTING – A sign or signs shall be erected on-site no more than 30 days or less than 10 days prior to the date of the Land Use Control Board hearing. See Sub-Section 9.3.4C of the UDC for further details on sign posting.

I (we) hereby make application for the Planned Development described above and on the accompanying materials. I (we) accept responsibility for any errors or omissions which may result in the postponement of the application being reviewed by the Memphis & Shelby County Land Use Control Board at the next available hearing date. I (We), owner(s) of the above described property hereby authorize the filing of this application and the above named persons to act on my behalf.

Todd Tobias	04.08.2021	John Behnke	04/08/2021
Property Owner of Record	Date	Applicant	Date

### GUIDE FOR SUBMITTING PLANNED DEVELOPMENT APPLICATION (OUTLINE PLAN APPROVAL/OUTLINE PLAN AMENDMENT)

A <u>THE APPLICATION</u> - Two (2) collated sets of this application in accordance with the requirements of the Unified Development Code and as outlined below shall be submitted to OPD. The following information is required to be submitted for consideration as a complete application, and except for copies of the Outline and/or Site/Concept Plan, shall be provided on sheets of 8.5"x11" in size. The application with original signatures shall be completed either with legible print or typewritten. Each application set shall be compiled in the following order:

- This application, 8.5"x11" Outline and/or Site/Concept Plan, Legal Description, Vicinity Map, 2-3 sets of gummed-backed Mailing Labels, 2 sets of paper copied Mailing Labels, Letter of Intent, 20"x24" Outline and/or Site/Concept Plan (folded), copy of Deed(s).
- 2) A compact disc with all submittal documents in "PDF" and any proposed conditions in "WORD".

#### B. <u>LETTER OF INTENT</u> - The letter shall include the following:

- A brief narrative statement generally describing the nature, location and extent of the development and the market it is intended to serve.
- b) A list of any professional consultants associated with the proposed development.
- c) A written statement generally describing the relationship of the proposed development to the current policies and plans of the City and County. The statement shall include how the proposed

Staff Report PD 21-15

#### LETTER OF INTENT

10 June 2021 Page 32

Spire Enterprises

April 4th, 2021

Brett Davis Land Use & Development Services Memphis & Shelby County division of Planning & Development City Hall, 125 N. Main Street, Suite 477 Memphis, Tennessee 38103

Re: Application for Planned Development approval Convenience store w/pumps | retail bays | community plaza 2977 Broad Avenue, Memphis, TN 38112

Dear Mr. Davis,

We are pleased to submit an Application for a Planned Development on behalf of San Investment 5 LLC, as applicant and also the existing owner of the subject property requesting approval for the development. The purpose of this application is to request approval for a Planned Development to allow a retail center to include retail bays, a convenience store with a fuel center and a community plaza.

Consultation with planning staff for pre-application review began in July 2020, however, the most recent review was done January 4<sup>th</sup>, 2021 to discuss the request, obtain forms, review process and look at mapping/plans of the proposed site.

The subject property is 1.636 acres in size in zoning district CMU-1. The land has been vacant for many years with previous development attempts having not been pursued. A planned development (PD15-318) was approved in December of 2015 which permitted convenience store with pumps.

Under the applicant's proposal the site will be developed with a new 8,365 sq. ft. multi-architectural designed building facing to the interior with pedestrian access to each store from Tillman. There will be up to 6 retail bays, a convenience store with 4 gasoline fuel pumps for a total of 8 individual pumps and a community plaza. The end cap stores will have covered outdoor seating. A bike rack with a bike aire/repair station will be located at the front of the complex for use free of charge. An original concept fuel canopy with a clock tower has been integrated in to the design. The stores and exterior parking lot will be well lighted with numerous security cameras. There will be a total of 26 parking spaces with two reserved for handicap. Landscaping is planned for all sides of the property. A community plaza with its own canopy, landscaping and power hook-ups will be on the East side of the property.

Traffic flow will ingress/egress primarily from Sam Cooper Boulevard and to a lessor degree from Broad Avenue with a single curb cut for each. The breaks in the land curbs on Broad Avenue will be reconfigured for access alignment. The gasoline pump placement will provide an efficient queuing pattern and ease of maneuverability within the site. At the request of Rev. Keith Norman of First Baptist Church, the applicant will work with DPD and Traffic Engineering for a signal at Broad Avenue and Tillman Street.

Letter of Intent

April 2021

10 June 2021 Page 33



The Long Range Transportation Plan has designated Sam Cooper as an Urban Freeway, Tillman as an Urban Minor Arterial and Broad Avenue as an Urban Other Principal Arterial. The traffic flow to and from the store will have negligible impact on residential areas.

Pursuant to Section 9.69 and Section 2.6.3-J of the UDC, Planned Development/SUP Permit Criteria a permit may be granted providing the stated criteria are met. [see attached for more detail] To wit:

- The drive thru queuing spaces and proposed uses streamline traffic flow/turning movements within the site and provide safe, easy access to and fro at the location. Ample parking spaces are provided to accommodate customers and employees.
- Overall uses at the property will provide desired services to the area and to travelers from Sam Cooper Blvd and is also pedestrian friendly.
- Adjacent properties will benefit from a clean, secure and modern retail center, convenience store facility and a community plaza.
- Adequate emergency services and street, sidewalk, curb cuts, utilities and sewer capacity exist.
- The completed design will be congruent with the surrounding area and its primary goal will be to serve the people nearby striving for a pleasant consumer shopping experience as well as the opportunity for a community gathering place.
- It is unlikely that any investor would develop this land for residential use.

Spire Enterprises is requesting a finding that developing the land for retail stores, a convenience store with gasoline pumps and community plaza at the subject site would be substantially in compliance with the policies, goals, objectives and spirit of Memphis/Shelby County zoning ordinance(s) and that a Planned Development for the proposed use should be granted.

Thank you,

SPIRE ENTERPRISES

John Behnke Consultant

#### PROPERTY OWNER'S AFFIDAVIT



### Property Owner's Affidavit

In the event the applicant is not the Owner, the following shall be signed and acknowledges by the owner.

Memphis and Shelby County Unified Development Code Section 12.3.1

OWNER: Includes the holder of legal title as well as holders of any equitable interest, such as trust beneficiaries, contract purchasers, option holders, lessees under leases having an unexpired term of at last ten years, and the like. Whenever a statement of ownership is required by the Memphis and Shelby County Unified Development Code, full disclosure of all legal and equitable interest in the property is required. Memphis and Shelby County Unified Development Code Section 12.3.1.

I, MVS Real Estate Mid-Town LLC, state that I have read the definition of "Owner" as outlined in the Memphis and Shelby County Unified Development Code Section 12.3.1 and hereby state that (select applicable box).

I am the owner of record as shown on the current tax rolls of the county Assessor of Property; the mortgage holder of record as shown in the mortgage records of the county Register of Deeds; purchaser under a land contract; a mortgagee or vendee in possession; or I have a freehold or lesser estate in the premises

I have charge, care or control of the premises as trustee, agent, executor, administrator, assignee, receiver, guardian or lessee (and have included documentation with this affidavit)

of the property located at 2977 Broad Avenue Memphis 38112 and further identified by Assessor's Parcel Number 037039 0009C for which an application is being made to the Division of Planning and Development.

Subscribed and swom to (or a	affirmed) before me this _	18 the day of	of April in the year of 202	12
Cal haba		$\subset$	de.	this
Signature of Notary Public	Christina M Sece Commission Number: 38 Notary Public	061	MVS - Todd To	obias, Principal

aion Expires: 07/09/2026

My Commission Expires @7-60-trace

Staff Report PD 21-15

### **SIGN AFFIDAVIT**

10 June 2021 Page 35

# AFFIDAVIT

Shelby County State of Tennessee

/,_John Behnke	, being duly sworn, depo	ose and say that at <u>3:00</u> am(pm)pn
theth day of		sted a Public Notice Sign(s) pertaining
to Case No	at	
		Use Control Board,Memphis
		ners for consideration of a proposed
		Special Use Permit,Zoning
District Map Amendment,	_ Street and/or Alley Closur	re), a photograph of said sign(s) being
attached hereon and a copy of the	he sign purchase receipt or i	rental contract attached hereto.
NA SKOD		mark at 2001
John Deenty		MAY 5th, 2021
Owner, Applicant or Representa	tive	Date
·		
Subscribed and sworn to before	me this <u>5th</u> day of	May , 20 <sup>21</sup> .
1 4 7	, )	
Ko Ka AV		
Notáry Public		
· · ·		MUE LAND
My commission expires: MY C	OMMISSION EXPIRES	State State
	APRIL 22, 2022	EL OF YZ
		ENNESSE DE
		EON PUTARY
		The oblic
		THEY COUNTIN
		THURSDAY &

Staff Report PD 21-15

### LETTERS RECEIVED

One letter of opposition was received at the time of publication. It is pasted below.

Hi Brett!

My name is Sean Davis and I am a lifelong resident of Memphis, TN and have lived in the Highpoint Terrace Neighborhood for the past 5 years. As a resident of this neighborhood and frequent cyclist who bikes to work and uses the Broad Avenue bike lanes to get to Overton Park from Highpoint to Downtown multiple times a week I would like to let my feelings be known about the proposed gas station at Sam Cooper and Broad Avenue is a very bad idea.

I am definitely against this gas station and would like to give you my personal feelings as to why I think this is a very bad idea from the viewpoint of someone who has logged hundreds of trips through that area in the past few years. Here are my main points:

1. Safety - This is my number one reason there should not be a gas station at that location. Creating an entrance where cars are pulling in and out constantly is going to create a huge safety issue for people walking and biking over there. I'd say over half the time I am biking on bike lanes on Broad and Tillman people just do not see cyclists and I'm having close calls all the time. I know there are other entrances to businesses like the Church Health Center where cars are turning but they would not have near the number of cars pulling in and out a gas station would. Also since Sam Cooper and Broad is so congested you are going to have cars blocking the bike lanes while waiting to exit the gas station.

Congestion - Sam Cooper and Broad is almost always congested right now and adding more traffic right there with people is going to make it much worse. There does need to be a light there and that's the only good thing this proposal has attached to it.

3. I know the gas station wants to be a place to hang out and they are trying to make this the main selling point to make it fit in with the neighborhood. I've never seen a gas station where people want to hang out no matter how many amenities are there. Watching cars and smelling all the interesting smells and sounds all the cars make going down Sam Cooper does not make a good place to hang out.

4. I think the last and easiest point I would like to make is that there is already a gas station across the street. I know many areas of the city have 2 gas stations across the street from each other but I think a special consideration should be made since Broad avenue is such a bike conduit to other parts of the city.

In closing, Broad Avenue has come a long way as a pedestrian and bicycle friendly part of town. I am young enough to remember driving with my parents down Broad before Sam Cooper bypassed it. I also remember how it was a ghost town for so many years until its recent resurgence. Its a very unique part of Memphis and please don't ruin the progress Broad Avenue has made by introducing even more automobile traffic to that area.

I am available to talk during the Zoom meeting about this on May 13th. Also my number is 901-277-3181 if you need to reach me in person.

Thank you for your time, Sean Davis

From:	Elizabeth Terrell
To:	Davis, Brett
Subject:	2977 Broad Ave.
Date:	Monday, June 7, 2021 7:24:35 PM

CAUTION: This email originated outside of the City of Memphis organization. Do not click links or open attachments unless you recognize the sender and know the content is safe.

Dear Mr. Davis,

I love that the outside of the shops architecturally reflect the time period of the beginning of the neighborhood. It makes this development fit into the neighborhood and shows the care and concern that Mr. Behnke has for the area. I look forward to seeing this development completed on this corner. I am a property owner in Binghampton and I am currently renovating a house there.

Sincerely, Rev. Liz Terrell 901-647-2788

Sent from my iPhone

I had the joy and pleasure of meeting with John Behnke on May 26th at 2977 Broad Ave. to discuss his plans for the development of that corner. I am totally in favor of this development. I think it will be a welcoming presence to travelers both entering and exiting the expressway. It will provide an area for people to sit outside and eat lunch, whether traveling or in the neighborhood. Bicyclists can stop and repair their bicycles, get refreshments and have access to restrooms.





July 1, 2021

Mr. Brett Davis, Municipal Planner Memphis/Shelby County Dept. of Planning & Development 125 N. Main Street, Suite 477 Memphis, TN 38103

Dear Mr. Davis,

We have received the site plan for the proposed development at Sam Cooper and Tillman. John Behnke has taken the time to review all of the details of the proposed plan and we are in support of the project.

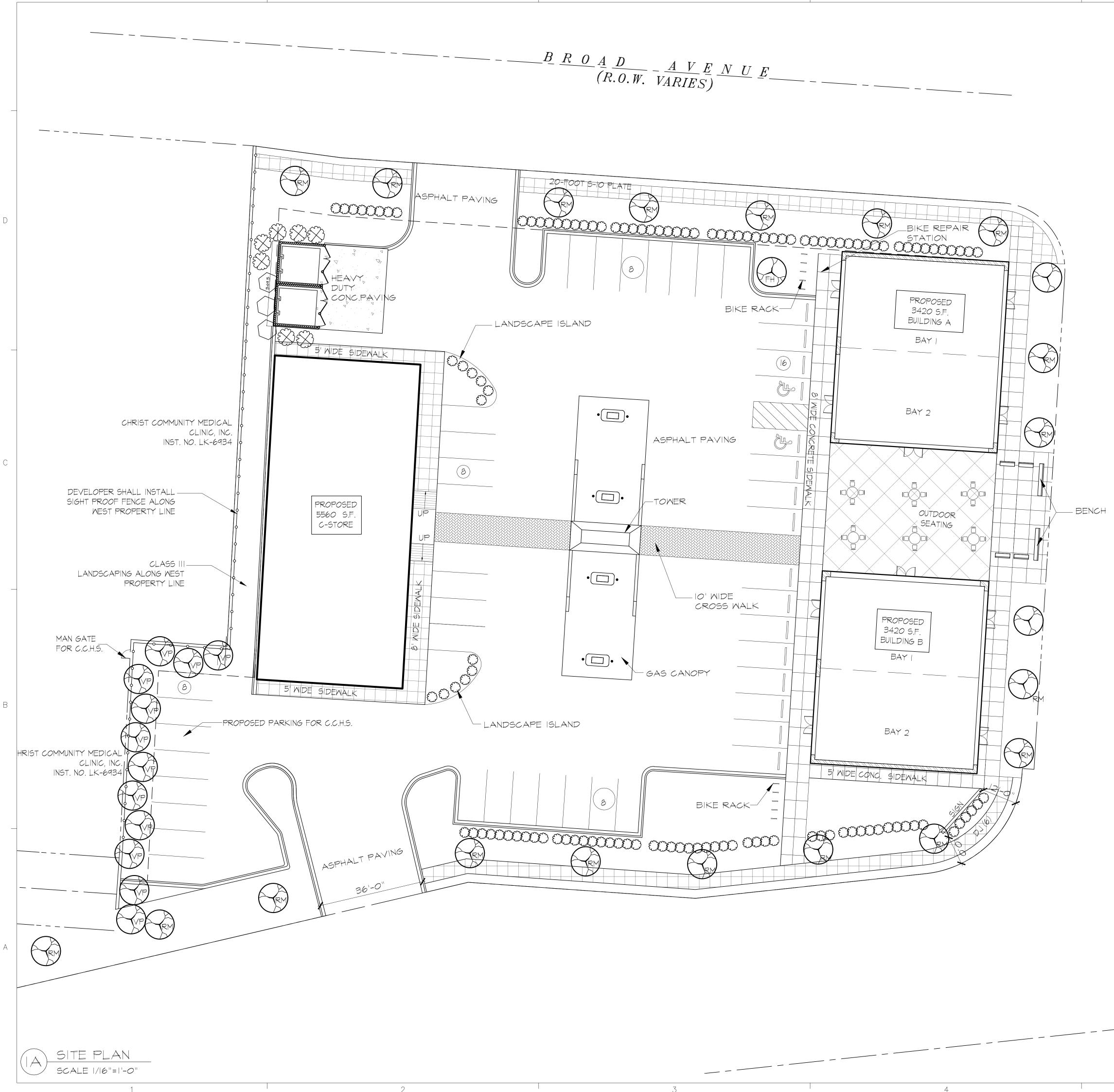
The developer has graciously offered to provide Christ Community Health Services with much needed parking for employees and medical staff at the Southwest corner of the proposed development. We would very much appreciate and respectfully ask that you and the City Council support us in integrating the additional parking we need into the final plan. This feature will ensure added safety and convenience to our people for access to our clinic.

We are delighted to see this land will finally be put to a productive use.

Sincerel

Shantelle Leatherwood Chief Executive Officer

cc: John Behnke Spire Enterprises



# OUTLINE PLAN CONDITIONS:

PERMITTED USES, BUILDING ENVELOPE STANDARDS, AND GENERAL DEVELOPMENT STANDARDS

A. AS IF ZONED COMMERCIAL MIXED USE - 2, WITH THE FOLLOWING EXCEPTIONS:

I. THE MAXIMUM HEIGHT SHALL BE 48 FEET.

II. A CLASS III LANDSCAPE BUFFER SHALL BE INSTALLED ALONG THE WESTERN PROPERTY LINE.

III. NO OUTDOOR DISPLAY, STORAGE, OR SALES SHALL BE PERMITTED, WITH THE EXCEPTION OF GAS SALES.

IV. NO WINDOW SIGNS OR PLASTIC SIGNS SHALL BE PERMITTED. V. ALL FACADES THAT FRONT TILLMAN SHALL HAVE A MINIMUM TRANSPARENCY OF 70% AS MEASURED BETWEEN 3 AND 8 FEET FROM THE FINISHED WALK. SIDE FACADES SHALL HAVE A MINIMUM TRANSPARENCY OF 30% AS MEASURED BETWEEN 3 AND 8 FEET FROM THE FINISHED WALK. REAR FACADES SHALL NOT HAVE A TRANSPARENCY REQUIREMENT.

VI. ALL FACADES SHALL BE OF MASONRY CONSTRUCTION, UNLESS OTHERWISE APPROVED BY THE ZONING

ADMINISTRATOR. ARTIFICIAL ARCHITECTURAL FEATURES SUCH AS FAUX WINDOWS SHALL NOT BE PERMITTED. PLASTIC AWNINGS SHALL NOT BE PERMITTED.

# ii. SITE DESIGN

A. THE CONVENIENCE STORE SHALL BE TO THE WEST OF THE GAS CANOPY. OTHER RETAIL SHALL BE TO THE EAST OF THE GAS CANOPY. ROBUST PEDESTRIAN FACILITIES CONSTRUCTED OF UNIQUE PAVERS OR A SIMILAR MATERIAL SHALL

CONNECT THE WESTERN AND EASTERN RETAIL AREAS TO EACH OTHER - AS WELL AS TO PUBLIC SIDEWALKS, BICYCLE

PARKING, ETC. SUCH FACILITIES SHOULD INCORPORATE A THOUGHTFULLY-DESIGNED, COVERED OR UNCOVERED

PEDESTRIAN AREA BETWEEN THE EASTERN RETAIL BAYS THAT MAY DOUBLE AS A QUASI-PUBLIC SPACE AND CENTER

ENTRYWAY. SPECIAL CONSIDERATION SHALL BE GIVEN TO THE COORDINATION, PLACEMENT, AND SCREENING OF UTILITIES. B. ALL PRIMARY ENTRANCES AND FACADES SHALL FROM

TILLMAN. SECONDARY CUSTOMER ENTRANCES THAT FRONT THE NORTH OR SOUTH MAY BE PERMITTED. HOWEVER, CUSTOMER ZIN ENTRANCES SHALL NOT BE PERMITTED TO FRONT THE WEST; SUCH REAR ENTRANCES MAY BE PERMITTED AS SERVICE

# ENTRANCES.

<u>R</u>I.

30

J R

I. IF - WITHIN THE EASTERN RETAIL AREA - A RETAIL BAY IS NOT WITHIN 20 FEET OF THE TILLMAN FACADE,

STAFF MAY PERMIT PRIMARY ENTRANCES THAT DO NOT FRONT THE EAST.

C. ACCESS POINTS SHALL BE OFFSET TO DISCOURAGE CUT-THROUGH TRAFFIC.

D. A BICYCLE REPAIR STAND AND AIR PUMP, SPECIFICATIONS OF WHICH SHALL BE APPROVED ADMINISTRATIVELY, SHALL BE INSTALLED FOR PUBLIC USE.

E. FINAL SITE DESIGN SHALL BE SUBJECT TO ADMINISTRATIVE APPROVAL.

# III. FINAL PLAN

A. A TRAFFIC IMPACT STUDY AND TRAFFIC SIGNAL WARRANT ANALYSIS SHALL BE CONDUCTED. IF WARRANTED, A TRAFFIC SIGNAL AT THE INTERSECTION OF BROAD AND TILLMAN SHALL BE DESIGNED AND INSTALLED BY THE APPLICANT. SUCH DESIGN SHALL ADDRESS THE HAMPLINE BICYCLE CORRIDOR. B. APPROVAL BY THE CITY ENGINEER MAY BE REQUIRED.

C. IF ADJACENT AUTUMN AVE. RIGHT-OF-WAY IS CLOSED, THAT STEPLAN LAND MAY BE INCORPORATED INTO THIS PLANNED DEVELOPMENT SUBJECT TO ADMINISTRATIVE APPROVAL.

# 1255 Lynnfield Road, Suite 226 Memphis, Tennessee 38139

NEERAJ KUMAR

B. Arch., M. Arch., M.C.R.P., LEED AP (BD+C) ARCHITECT (MS License No. 5279)

Telephone: 901.603-8765 E-Mail: designgroup50@yahoo.com

OWNER NAME AND ADDRESS

# **BROAD AVENUE** PLAZA,

# SAM COOPER **BLVD & TILLMAN** ST MEMPHIS, TN

CONSULTANTS NAME:



ISSUE \ REVISION DATE 07/20/2021 REVIEW

DRAWING NAME

DRAWING NUMBER:

A100



	NEERAJ KUMAR B. Arch., M. Arch., M.C.R.P., LEED AP (BD+C) ARCHITECT (MS License No. 5279) 1255 Lynnfield Road, Suite 226 Memphis, Tennessee 38139 Telephone: 901.603–8765 E-Mail: designgroup50@yahoo.com
	SAM COOPER BLVD & TILLMAN ST MEMPHIS, TN
	CONSULTANTS NAME:
	EOR REWIEW
	NO.         DATE         ISSUE \ REVISION           01         07/20/2021         REVIEW
	DRAWING NAME BUILDING A & BUILDING B EXTERIOR ELEVATIONS
5	 DRAWING NUMBER:



	COU	CITY OF MEN		GHEFT
		NCIL AGENDA CHI	ECK OFF	
ONE ORIGINAL     ONLY STAPLED				Planning & Development DIVISION
TO DOCUMENTS	Planning & 7	COMMITTE		<u>1021</u>
		PUBLIC SESSION:	DATE <u>10/5/2</u>	
		PUBLIC SESSION:	<u>10/5/2</u> DATE	
ITEM (CHECK ONE)				
ORDINANCE				PTANCE / AMENDMENT PUBLIC HEARING
OTHER:				
ITEM DESCRIPTION:	A resolution approvi	ing a street closure and v	vacation	
CASE NUMBER:	SAC 21-06			
<b>DEVELOPMENT:</b>	Right-of-way closur	e and vacation		
LOCATION:	Michigan Street betw	veen East E.H. Crump E	Blvd and Ea	st Virginia Avenue
COUNCIL DISTRICTS:	District 6 and Super	District 8 – Positions 1,	2, and 3	
<b>OWNER/APPLICANT:</b>	Shelby Electric Co.			
<b>REPRESENTATIVES:</b>	Allen & Hoshall			
<b>EXISTING ZONING:</b>	Gateway District			
<b>REQUEST:</b>	Close and vacate right-of-way of a section of Michigan Street located between East Virginia Avenue and East EH Crump Boulevard			
AREA:	+/-18,819 Square fee	et of ROW		
<b>RECOMMENDATION:</b>	<b>DN:</b> The Division of Planning and Development recommended <i>Approval with conditions</i> The Land Use Control Board recommended <i>Approval with conditions</i>			
RECOMMENDED COUNC				
	Set h	earing date for -October	: 5, 2021	
PRIOR ACTION ON ITEM:				
<u>(1)</u> 09/9/2021		APPROVAL - (1) AP DATE	PROVED	(2) DENIED
(1) Land Use Control Board		ORGANIZATION - (	· /	
		(2) GOV'T. ENTITY	(3) COUN	CIL COMMITTEE
FUNDING:				
		REQUIRES CITY EXPENDITURE - (1) YES (2) NO AMOUNT OF EXPENDITURE		
\$		REVENUE TO BE R		
SOURCE AND AMOUNT O	F FUNDS	OPERATING BUDG	ET	
<u>\$</u>		CIP PROJECT #	E I	
\$		FEDERAL/STATE/C	OTHER	
ADMINISTRATIVE APPRO	OVAL:	<u>DATE</u>	<u>POSI</u>	<u>TION</u>
			MUN	ICIPAL PLANNER
			DEPU	TY ADMINISTRATOR
			ADM	INISTRATOR
			DIRE	CTOR (JOINT APPROVAL)
			COM	PTROLLER
	FINANCE DIRECTOR			
			CITY	ATTORNEY
			Сніе	F ADMINISTRATIVE OFFICER
·				
				MITTEE CHAIRMAN



# Memphis City Council Summary Sheet

# SAC 21-06

Resolution requesting to close and vacate right-of-way of a section of Michigan Street located between East Virginia Avenue and East EH Crump Boulevard:

- This item is a resolution with conditions to allow the above; and
- The Division of Planning & Development at the request of the Owner/Applicant(s): Shelby Electric Co.and Representative(s): Allen & Hoshall; and
- This item may require a new public improvement contract.



# RESOLUTION

A resolution approving the closure of a section of Michigan Street between East Virginia Avenue and East E.H. Crump Boulevard, known as case number SAC 21-06.

WHEREAS, the City of Memphis is the owner of real property known as Michigan Street

between East Virginia Avenue and East E.H. Crump Boulevard in Memphis, Tennessee and being

more particularly described as follows:

Commencing at the centerline intersection of E.H. Crump Boulevard (92'ROW) and South Main Street (60'ROW); thence with a portion of the centerline of said E.H. Crump Boulevard, South 86°29'08" East a distance of 180.09' to a point; thence departing from and perpendicular to said centerline, North 03°30'52" East a distance of 46.00 to the intersection of the north right of way line E.H. Crump Boulevard with the west right of way line of Michigan Street (60'ROW) and being the **True Point of Beginning** (TNSPC N:313257.41, E:755102.76); thence with said west right of way line of Michigan Street, North 05°49'52" East a distance of 313.65' to the intersection with the south right of way line of East Virginia Avenue (65'ROW); thence departing from said west right of way line with the easterly prolongation of said south right of way line, South 86°29'08" East a distance of 60.05' to the intersection with the east right of way line of Said south right of way line of Said South 105°49'52" West a distance of 313.65 to the intersection with said north right of way line of E.H. Crump Boulevard; thence with the westerly prolongation of said north right of way line of Said south 13.65 to the intersection with said north right of way line of E.H. Crump Boulevard; thence with the westerly prolongation of said north right of way line, North 86°29'08" West a distance of 313.65 to said **True Point Of Beginning**.

Said described portion of Michigan Street containing 18,819 square feet or 0.43 acres, more or less.

WHEREAS, the City of Memphis has reviewed the recommendation of the Land Use

Control Board and the report and recommendation of the Division of Planning and Development

and desires to close the hereinabove described public right-of-way and it is deemed to be in the

best interest of the City of Memphis that said public right-of-way be vacated, and revert to the

abutting property owner(s); and

WHEREAS, a public hearing in relation thereto was held before the Memphis and Shelby

County Land Use Control Board on September 9, 2021, and said Board has submitted its findings

and recommendation to the Council of the City of Memphis subject to the following conditions:

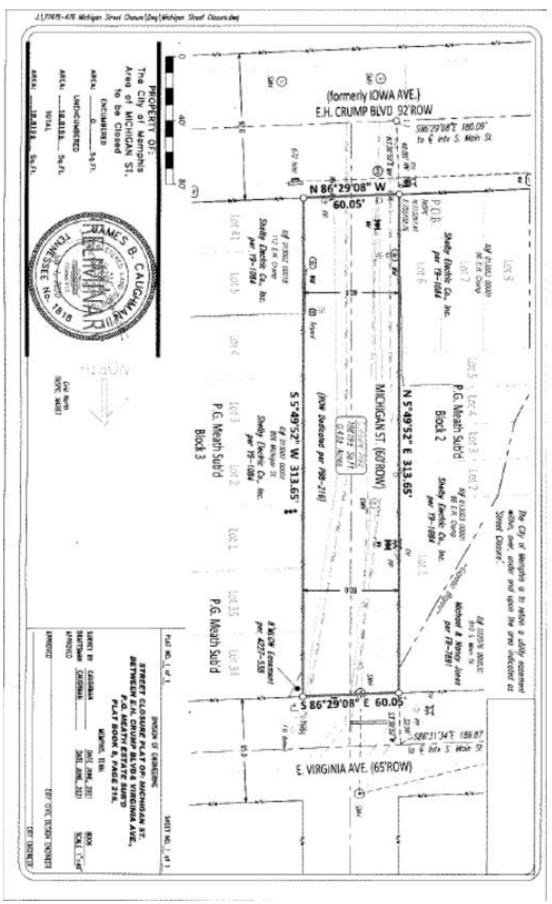
- 1. Provide easements for existing sanitary sewers, drainage facilities, and other utilities or relocate at developer's expense.
- 2. The applicant shall provide for the construction of curb, gutter and sidewalk across the closure as required by the City Engineer. If the City Engineer approves access, the applicant shall construct a City Standard curb cut across the closure, all to the satisfaction of the City Engineer, and at the applicant's expense. The applicant shall enter into a Standard Improvement Contract or obtain a curb cut permit from the City Engineer to cover the above required construction work.
- 3. The applicant shall comply with all conditions of the closure within three years of the conditional approval of the closure by the City Council.

**NOW THEREFORE BE IT RESOLVED**, by the Council of the City of Memphis that the above described public right-of-way be and is hereby closed for public use, subject to the aforementioned conditions.

**BE IT FURTHER RESOLVED**, that the Mayor is hereby authorized to execute all Quitclaim Deed(s) to the owners of the properties abutting on the above described public right-of-way, said Deeds not to be delivered until the conditions herein stated have been met by applicant.

**BE IT FURTHER RESOLVED**, that a copy of this resolution be sent to the Lawyers Title Insurance Company, the Memphis Title Company, the Chicago Title Company, the Security Title Company and the Shelby County Property Assessor's Office. ATTEST:

Cc: Division of Planning and Development – Land Use and Development Services City Engineering – Land Development City Real Estate



### **RIGHT OF WAY VACATION PLAT**

# LAND USE CONTROL BOARD RECOMMENDATION

At its regular meeting on *Thursday, September 9, 2021*, the Memphis and Shelby County Land Use Control Board held a public hearing on the following application:

CASE NUMBER:	SAC 21-06
LOCATION:	Michigan Street between East E.H. Crump Blvd and East Virginia Avenue
COUNCIL DISTRICT(S):	District 6 and Super District 8
OWNER/APPLICANT:	Shelby Electric Co.
REPRESENTATIVE:	Allen & Hoshall
REQUEST:	Close and vacate the public right-of-way of Michigan Street a north- south public street between East E.H. Crump Blvd and East Virginia Avenue.
EXISTING ZONING:	Gateway District
AREA:	+/-18,819 Square feet of ROW

The following spoke in support of the application: None

### The following spoke in opposition of the application: None

The Land Use Control Board reviewed the application and the staff report. A motion was made and seconded to recommend approval with conditions of the application.

The motion passed by a unanimous vote of 9-0 on the consent agenda.

Respectfully,

chhan

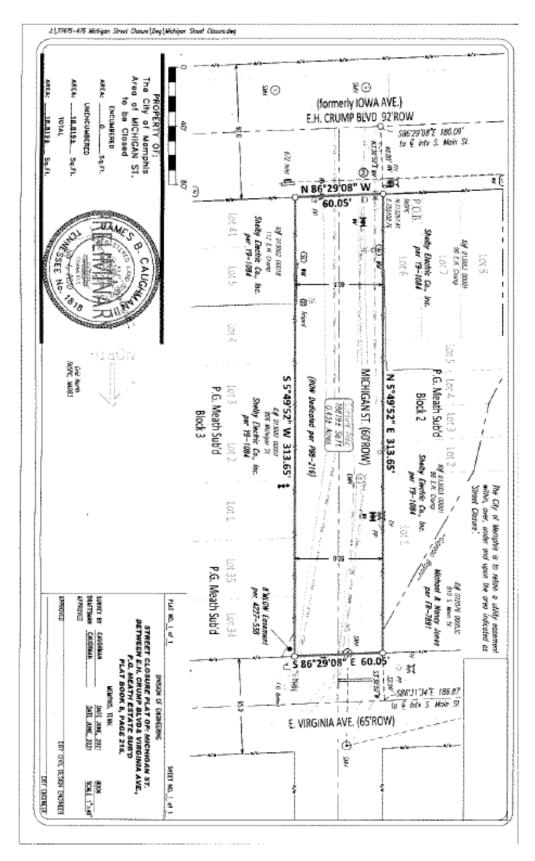
Seth Thomas Municipal Planner Land Use and Development Services Division of Planning and Development

Cc: Committee Members File

## SAC 21-06 CONDITIONS

- 1. Provide easements for existing sanitary sewers, drainage facilities, and other utilities or relocate at developer's expense.
- 2. The applicant shall provide for the construction of curb, gutter and sidewalk across the closure as required by the City Engineer. If the City Engineer approves access, the applicant shall construct a City Standard curb cut across the closure, all to the satisfaction of the City Engineer, and at the applicant's expense. The applicant shall enter into a Standard Improvement Contract or obtain a curb cut permit from the City Engineer to cover the above required construction work.
- 3. The applicant shall comply with all conditions of the closure within three years of the conditional approval of the closure by the Council of the City of Memphis.

### **CLOSURE PLAT**



3

# MEMPHIS AND STAFF REPORT

### AGENDA ITEM: 12

CASE NUMBER:	SAC 21-06	L.U.C.B. MEETING:	September 9, 2021
LOCATION:	Michigan Street between East E.H. Crump Blvd and East Virginia Avenue		
COUNCIL DISTRICT:	District 6 and Super District 8		
OWNER/APPLICANT:	Shelby Electric Co.		
REPRESENTATIVE:	Allen & Hoshall		
REQUEST:	Close and vacate the public right street between East E.H. Crump E	, 0	•
AREA:	+/-18,819 Square feet of ROW		
EXISTING ZONING:	Gateway District		

# CONCLUSIONS

- 1. The applicant is seeking to close and vacate right-of-way of a section of Michigan Street located between East Virginia Avenue and East EH Crump Boulevard.
- 2. The applicant sites vehicles traveling at excessive speeds and pedestrian safety for the employees moving between buildings as reasons for this request.
- 3. The closure of the subject right-of-way would not have any undue or substantial effect upon the existing vehicular and pedestrian traffic flow of the surrounding area.

# **CONSISTENCY WITH MEMPHIS 3.0**

The Memphis 3.0 Plan does not make recommendations for street closures.

# RECOMMENDATION

# Approval with conditions

Staff Report SAC 21-06

### **GENERAL INFORMATION**

Zoning Atlas Page: 1930

Existing Zoning: Gateway

### PUBLIC NOTICE

In accordance with Sub-Section 9.3.4A of the Unified Development Code, a notice of public hearing is required to be mailed and signs posted. A total of 30 notices were mailed on August 27, 2021, and a total of 2 signs posted on each end of the right-of-way to be closed and vacated. The sign affidavit has been added to this report.

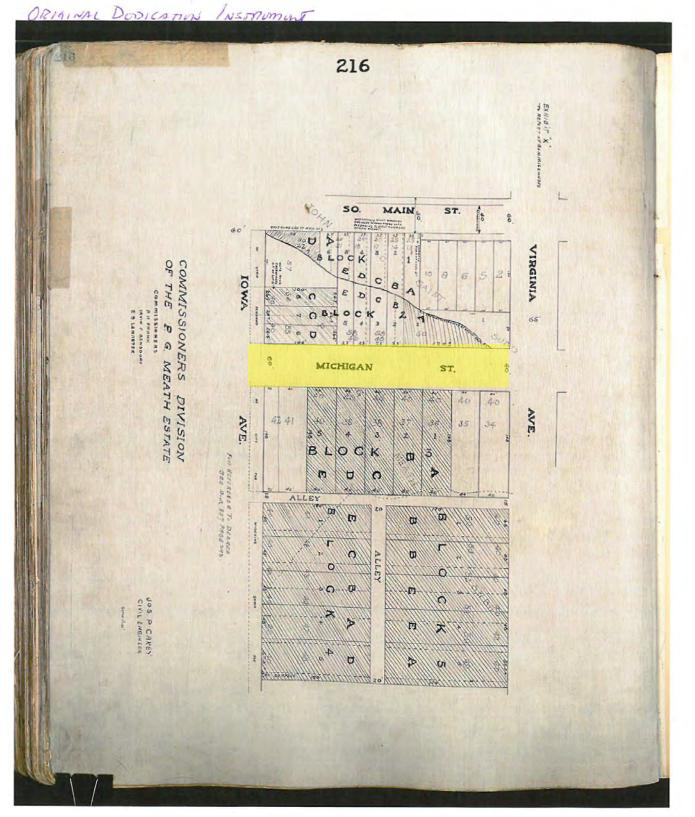
### LOCATION MAP



Subject right-of-way located within the pink circle, South Memphis

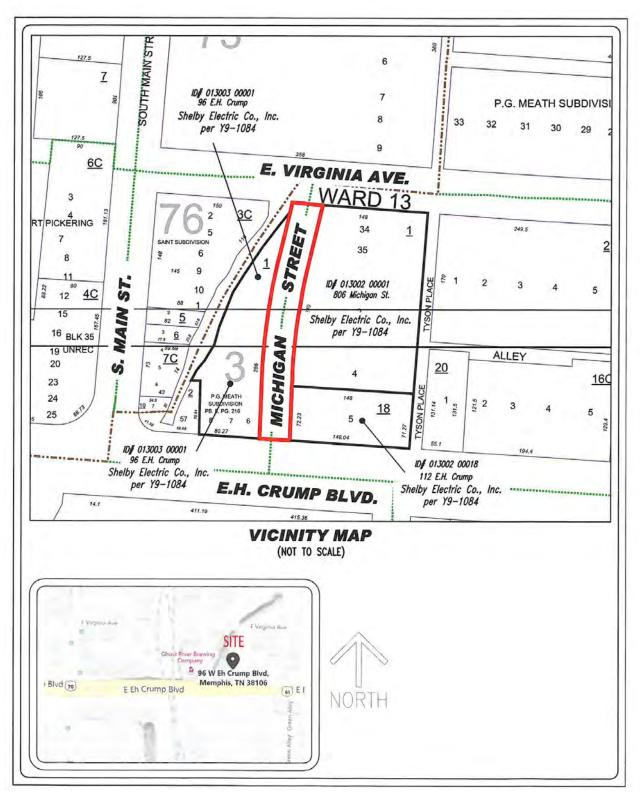
Staff Report SAC 21-06

### **Original Dedication Instrument**



Subject right-of-way highlighted in yellow

### **VICINITY MAP**



Subject right-of-way outlined in red

# Staff Report SAC 21-06

# AERIAL



Subject right-of-way outlined in yellow

### **ZONING MAP**



### Subject right-of-way highlighted in yellow

**Existing Zoning:** Gateway

### Surrounding Zoning

North: South Downtown Business

East: Gateway

South: Gateway

West: Gateway and Bluffview

### Staff Report SAC 21-06

### LAND USE MAP



## SITE PHOTOS

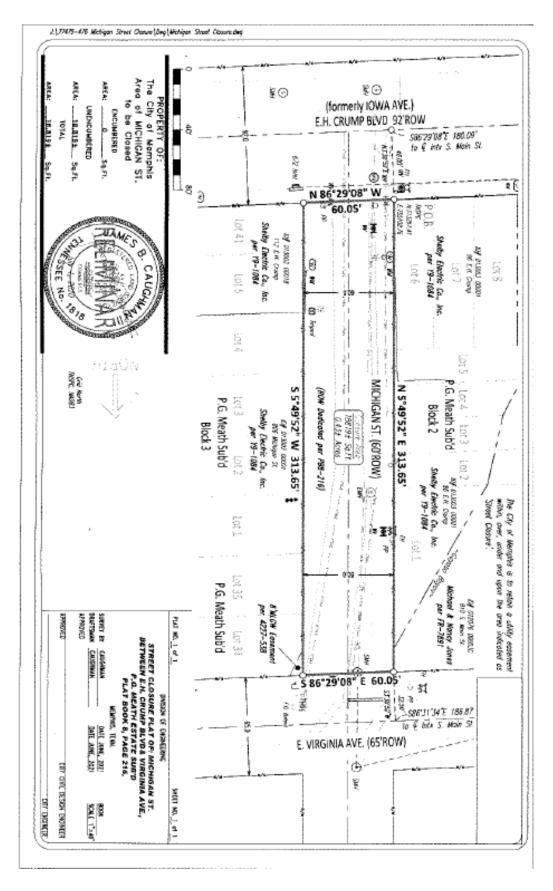


View of access point to the subject right-of-way from E.H. Crump Boulevard facing north



View of access point to the subject right-of-way from the East Virginia Avenue facing south

### **RIGHT-OF-WAY VACATION PLAT**



#### **LEGAL DESCRIPTION**

#### STREET CLOSURE OF

#### **MICHIGAN STREET**

### BETWEEN E.H. CRUMP BOULEVARD AND EAST VIRGINIA AVENUE

Being all that portion of Michigan Street location north of E.H. Crump Boulevard (formerly Iowa Avenue) and south of East Virginia Avenue as shown on the 'Commissioners Division of the P.G. Meath Estate' as recorded in Plat Book 8, Page 216 at the Shelby County Register's Office, City of Memphis, State of Tennessee being more particularly described by metes and bounds as follows:

Commencing at the centerline intersection of E.H. Crump Boulevard (92'ROW) and South Main Street (60'ROW); thence with a portion of the centerline of said E.H. Crump Boulevard, South 86°29'08" East a distance of 180.09' to a point; thence departing from and perpendicular to said centerline, North 03°30'52" East a distance of 46.00' to the intersection of the north right of way line of said E.H. Crump Boulevard with the west right of way line of Michigan Street (60'ROW) and being the **TRUE POINT OF BEGINNING** (TNSPC N:313257.41, E:755102.76); thence with said west right of way line of Michigan Street, North 05°49'52" East a distance of 313.65' to the intersection with the south right of way line of East Virginia Avenue (65'ROW); thence departing from said west right of way line with the easterly prolongation of said south right of way line, South 86°29'08" East a distance of 60.05' to the intersection with the east right of way line of Said Michigan Street; thence departing from said south right of way line with said east right of way line of Michigan Street; thence departing from said south right of way line with said east right of way line of Said Michigan Street; thence departing from said south right of way line with said east right of way line of Michigan Street; south 05°49'52" West a distance of 313.65' to the intersection with the intersection with said north right of way line of E.H. Crump Boulevard; thence with the westerly prolongation of said north right of way line, North 86°29'08" West a distance of 60.05' to said **TRUE POINT OF BEGINNING**.

Said described portion of Michigan Street containing 18,819 square feet or 0.43 acres, more or less.

Staff Report SAC 21-06

### STAFF ANALYSIS

### **Request and Reason**

The application and letter of intent have been added to this report.

The request is to close and vacate right-of-way of a section of Michigan Street located between East Virginia Avenue and East EH Crump Boulevard. The applicant sites vehicles traveling at excessive speeds and pedestrian safety for the employees moving between buildings as reasons for this request.

### Site Description

The subject right-of-way is a +/-60.05-foot wide and +/-313.65-foot long public street for a total area of +/-0.423 acres (18,819 Square Feet) between E.H. Crump Boulevard and East Virginia Avenue. The subject right-of-way is located in-between three parcels (013003 00001, 013002 00001, and 013002 00018) owned by Shelby Electric Company Inc.

### **Supplementary**

The portion of Michigan Street north of East Virginia Avenue was closed November 6, 2007.

If approved, this proposed closure of Michigan Street will deed over the last section of the Street north of E.H. Crump.

### **Consistency with Memphis 3.0**

The Memphis 3.0 Plan does not make recommendations related to street closures.

### **Conclusions**

The applicant is seeking to close and vacate right-of-way of a section of Michigan Street located between East Virginia Avenue and East EH Crump Boulevard.

The applicant sites vehicles traveling at excessive speeds and pedestrian safety for the employees moving between buildings as reasons for this request.

The closure of the subject right-of-way would not have any undue or substantial effect upon the existing vehicular and pedestrian traffic flow of the surrounding area.

### RECOMMENDATION

Staff recommends approval with conditions.

### **Conditions**

- 1. Provide easements for existing sanitary sewers, drainage facilities, and other utilities or relocate at developer's expense.
- 2. The applicant shall provide for the construction of curb, gutter and sidewalk across the closure as required by the City Engineer. If the City Engineer approves access, the applicant shall construct a City Standard curb cut across the closure, all to the satisfaction of the City Engineer, and at the applicant's expense. The

applicant shall enter into a Standard Improvement Contract or obtain a curb cut permit from the City Engineer to cover the above required construction work.

3. The applicant shall comply with all conditions of the closure within three years of the conditional approval of the closure by the Council of the City of Memphis.

### **DEPARTMENTAL COMMENTS**

The following comments were provided by agencies to which this application was referred:

### **City/County Engineer:**

CITY ENGINEERING COMMENTS DATE: 8/20/2021

CASE: SAC-21-006

### NAME: Michigan Street Closure

1. Standard Subdivision Contract or Right-Of-Way Permit as required in Section 5.5.5 of the Unified Development Code.

### Sewers:

2. Dedicate 15 ft sewer easement that is centered on the existing sanitary sewer line in the street.

### Roads:

- 3. The Developer shall be responsible for the repair and/or replacement of all existing curb and gutter along the frontage of this site as necessary.
- 4. All existing sidewalks and curb openings along the frontage of this site shall be inspected for ADA compliance. The developer shall be responsible for any reconstruction or repair necessary to meet City standards.

### **Traffic Control Provisions:**

- 5. The developer shall provide a traffic control plan to the city engineer that shows the phasing for each street frontage during demolition and construction of curb gutter and sidewalk. Upon completion of sidewalk and curb and gutter improvements, a minimum 5 foot wide pedestrian pathway shall be provided throughout the remainder of the project. In the event that the existing right of way width does not allow for a 5 foot clear pedestrian path, an exception may be considered.
- 6. Any closure of the right of way shall be time limited to the active demolition and construction of sidewalks and curb and gutter. Continuous unwarranted closure of the right of way shall not be allowed for the duration of the project. The developer shall provide on the traffic control plan, the time needed per phase to complete that portion of the work. Time limits will begin on the day of closure and will be monitored by the Engineering construction inspectors on the job.
- 7. The developer's engineer shall submit a Trip Generation Report that documents the proposed land use, scope and anticipated traffic demand associated with the proposed development. A detailed Traffic Impact Study will be required when the accepted Trip Generation Report indicates that the number for projected trips meets or exceeds the criteria listed in Section 210-Traffic Impact Policy for Land Development of the City of Memphis Division of Engineering Design and Policy Review Manual. Any required Traffic Impact Study will need to be formally approved by the City of Memphis, Traffic Engineering Department.

### Curb Cuts/Access:

8. The City Engineer shall approve the design, number and location of curb cuts.

Staff Report SAC 21-06

9. Any existing nonconforming curb cuts shall be modified to meet current City Standards or closed with curb, gutter and sidewalk.

### **Street Closures:**

- 10. Provide easements for existing sanitary sewers, drainage facilities and other utilities or relocate at developer's expense.
- 11. City sanitary sewers/drainage facilities are located within the proposed closure area.
- 12. The applicant shall provide for the construction of curb, gutter and sidewalk across the closure as required by the City Engineer. If the City Engineer approves access, the applicant shall construct a City Standard curb cut across the closure, all to the satisfaction of the City Engineer, and at the applicant's expense. The applicant shall enter into a Standard Improvement Contract or obtain a curb cut permit from the City Engineer to cover the above required construction work.
- 13. The applicant shall comply with all conditions of the closure within 3 years of the conditional approval of the closure by the City Council.

City/County Fire Division:	No comments received.	
City Real Estate:	No comments received.	
City/County Health Department:	No comments received.	
Shelby County Schools:	No comments received.	
Construction Code Enforcement:	No comments received.	

### Memphis Light, Gas and Water:

- MLGW has existing utility distribution facilities within the present public road/alley right of way. The City of Memphis shall retain an easement across the proposed street closure, from edge to edge of the road right of way, to accommodate any existing public utilities, including electric, gas, water, CATV, telephone, sewer, drainage, etc
- It is the responsibility of the owner/applicant to bear the cost if it is necessary for MLGW facilities to be installed, removed or relocated.
- MLGW reserves the right to retain a utility right-of-way within that portion of the existing public road right of way at all times for existing utilities, or the owner/applicant may choose to relocate existing utilities at the expense of the owner/applicant.
- MLGW must be able to access any overhead or underground facilities. Consequently, no permanent structure(s) shall be constructed or erected within that portion of the existing public road right of way including fences, buildings, patios, vehicle parking or paving.
- No permanent structures, development or improvements are allowed within any utility easements, without prior MLGW written approval.
- Underground Utility separation and clearance: The subject property is encumbered by existing utilities which may include overhead and underground facilities. It is the responsibility of the owner/applicant to maintain a

minimum 3-foot (3') separation between any existing underground service lines or utilities and any proposed permanent structure or facility. This separation is necessary to provide sufficient space for any excavations to perform service, maintenance or replacement of existing utilities.

- If there are **existing fire hydrants** within the proposed closure of the public right-of-way, <u>these hydrants will</u> <u>become public hydrants on private property</u>, and the owner/applicant will be billed an annual maintenance fee <u>on a monthly basis</u> by MLGW.
- If there are **existing street lights** within the proposed closure of the public right-of-way, <u>MLGW will remove all</u> <u>street lights</u>, and abandon underground electric feeds or remove overhead electric feeds at the expense of the owner/applicant.
- STREET NAMES: It is the responsibility of the owner/applicant to contact MLGW–Address Assignment @ 729-8628 and submit proposed street names for review and approval. Please use the following link to the MLGW Land & Mapping website for Street Naming Guidelines and the Online Street Name Search: <u>http://www.mlgw.com/builders/landandmapping</u>
- It is the responsibility of the owner/applicant to identify any utility easements, whether dedicated or prescriptive (electric, gas, water, CATV, telephone, sewer, drainage, etc.), which may encumber the subject property, including underground and overhead facilities. No permanent structures will be allowed within any utility easements.
- It is the responsibility of the owner/applicant to contact TN-1-CALL @ 1.800.351.1111, before digging, and to determine the location of any underground utilities including electric, gas, water, CATV, telephone, etc.
- It is the responsibility of the owner/applicant to contact MLGW-Property Management, Land Rights Specialist @ 901-528-4186 to request a Release Deed for release of easement for any existing MLGW Easement(s) in conflict with the proposed development.
- It is the responsibility of the owner/applicant to pay the cost of any work performed by MLGW to install, remove or relocate any facilities to accommodate the proposed development.
- It is the responsibility of the owner/applicant to identify any utility easements, whether dedicated or prescriptive (electric, gas, water, CATV, telephone, sewer, drainage, etc.), which may encumber the subject property, including underground and overhead facilities. No permanent structures will be allowed within any utility easements.
- It is the responsibility of the owner/applicant to comply with the National Electric Safety Code (NESC) and maintain minimum horizontal/vertical clearances between existing overhead electric facilities and any proposed structures.
- It is the responsibility of the owner/applicant to comply with Memphis/Shelby County Zoning Ordinance Landscape and Screening Regulations.
- Street Trees are prohibited, subject to the review and approval of the landscape plan by MLGW Engineering. It is the responsibility of the owner/applicant to submit a detailed landscape plan to MLGW Engineering.
- Landscaping is prohibited within any MLGW utility easement without prior MLGW approval.
- It is the responsibility of the owner/applicant to submit a detailed plan to MLGW Engineering for the purposes of determining the availability and capacity of existing utility services to serve any proposed or future development(s).
- Fire Protection Water Services: It is the responsibility of the owner/applicant to contact MLGW Water Engineering @ 901-528-4720 to obtain fire protection/water flow information. If water main extensions and/or an increase in existing main sizes are needed to meet the minimum fire flow rate to serve the proposed development, the owner/applicant will be responsible for the cost of these improvements.
  - Please refer to MLGW Service Policy Manual Water Main Extensions, <u>Section 4.3</u> which is available online at the following MLGW website:
  - o <a href="http://www.mlgw.com/images/content/files/pdf/ServicePolicyManual.pdf">http://www.mlgw.com/images/content/files/pdf/ServicePolicyManual.pdf</a>
- It is the responsibility of the owner/applicant to submit a detailed plan to MLGW Engineering for the purposes of determining the availability and capacity of existing utility services to serve any proposed or future development(s). Application for utility service is necessary before plats can be recorded.
  - All residential developers must contact MLGW's Residential Engineer at Builder Services: (901) 729-8675 to initiate the utility application process.

- All commercial developers must contact MLGW's Builder Services line at 729-8630 (select option 2) to initiate the utility application process.
- It is the responsibility of the owner/applicant to pay the cost of any utility system improvements necessary to serve the proposed development with electric, gas or water utilities.

Office of Sustainability and Resilience: No comments received.

Office of Comprehensive Planning: No comments received.

Staff Report SAC 21-06

#### APPLICATION



## Memphis and Shelby County Office of Planning and Development CITY HALL 125 NORTH MAIN STREET, SUITE 476, MEMPHIS, TENNESSIC 38103-2084 (2011)363-6019

#### APPLICATION FOR RIGHT-OF-WAY VACATION/ STREET/ALLEY/CLOSURE APPROVAL

PLEASE	TYPE OR PRINT	_
Name of/Street/Alley/ROW: Michigan Street		
Property Owner of Record: City of Memphis	Phone #: 90	1.636.6830
Mailing Address: 125 N. Main Street	City/State: Memphis, TN	Zip 38103
Property Owner E-Mail Address: CBV YAA @S		
Applicant: Shelby Electric Co., Inc.		.848.1545
Mailing Address: 96 E.H. Crump Blvd.	City/State: Memphis, TN	Zip 38106
Applicant E- Mail Address: RLCath@Shelby		
Representative: Bodney Leath	Phone #: 901	.848.1545
Mailing Address: 96 E.H. Crump Blvd.	City/State: Memphis, TN	Zip 38106
Representative E-Mail Address: BLOAth @Shelb		
Engineen/Surveyor: Allen&Hoshall, Inc.	Phone # 901.	820.0820
Mailing Address: 1661 International Dr., #100	City/State: Memphis, TN	Zip 38120
Engineer/Surveyor E-Mail Address: jcaughman@all		
Closure Street Address Location: Michigan Street b		ia Ave.
Inside of Memphis City Limits	Ves No	
Unincorporated Shelby County	Yes VNo	
City of Reserve Area	Nes VNo	
Distance to nearest intersecting street: 180' East of S	outh Main Street	
Area of ROW: 18,819+ Square-Feet/	Acres Length x Width of ROW: 314	'x60' Fee
Closure starts at: E.H. Cono Bradimard Proceeds to Faal Virgina Nomun		an

Date

2

PRE-APPLICATION CONFERENCE - Not more than six (6) months nor less than five (5) working days prior to filing an application, the applicant shall arrange for a mandatory pre-application conference with OPD.

Pre-Application Conference held on: 5/18/2021 with Seth Themas

I (we) hereby make application for approval of the street/alley closure described above and on the accompanying materials and closure plat. I (we) accept responsibility for any errors or omissions which may result in the postponement of the application being reviewed by the Memphis & Shelby County Land Use Control Board at the next available hearing date. I (We), owner(s) of the above described property hereby authorize the filing of this application and the above named persons to act on my behalf.

Shelby Electric Lempuny, Inc. Property Owner of Record	7 2 Date	21 Applicant	T/sol2 Date
Property Owner of Record*	Date	Applicant	Date
Property Owner of Record*	Date	Applicant	Date
Property Owner of Record*	Date	Applicant	Date

Date

Every property owner that both abuts the right-of-way to be closed and will be deeded a respective portion shall sign this application unless the signee above is a duly elected representative of a homeowners or property owners association that will be taking ownership of the vacated right of way. See Item H at the bottom of this application for further instructions and exceptions.

Applicant

Types of Vacation (from Chapter 9.8 of the Unified Development Code)

Property Owner of Record\*

1. Conversions (public-to-private street conversions, pursuant to Section 5.2.18 of the UDC).

Note: street conversions entirely within approved subdivisions or planned developments shall be processed as revisions to the subdivision plat or planned development plat. Please refer to those appropriate applications.

- 2. Physical closures (street and alley closures that involve the physical closure of an existing street or alley)
- 3. Abandonment (divesture of abandoned or excess right-of-way, paper streets, paper alleys and easements)

SIGN POSTING - A sign or signs shall be erected on-site no more than 30 days or less than 10 days prior to the date of the Land Use Control Board hearing. See Sub-Section 9.3,4C of the UDC for further details on sign posting.

Staff Report SAC 21-06

#### LETTER OF INTENT

Shelby Electric Co. 96 East E.H. Crump Bivd. Memphis, TN 38106 (901) 947-7300 Bids@ShelbyElectric.net

Mr. Seth Thomas Municipal Planner Land Use and Development Services Division of Planning and Development 125 N. Main, Ste 477 Memphis, TN 38103

RE: Letter of Intent – Road Closure Michigan Street

Dear Mr. Thomas,

The intent of this project is to close Michigan St. between East EH Crump Blvd and East Virginia St. This portion of Michigan Street runs between two buildings, both of which are owned by Shelby Electric Company, Inc. Traffic often uses this street and cut-through to avoid the stop light at Crump and South Main. Traveling at excessive speeds, multiple accidents have occurred involving our employee's parked vehicles. There is a great deal of foot traffic by our employees and there are safety concerns as vehicle speed through Michigan Street. The professional consultant associated with this proposed road closure is Allen & Hoshall.

Sincerely,

and Rody Firsth

James Rodney Leath President

#### **SIGN AFFIDAVIT**

#### AFFIDAVIT

Shelby County State of Tennessee

Owner, Applicant or Representative

Date

8/26/2021

Hugu Subscribed and swom to before me this de day of 20

Notary Public

My commission expires: 4-30-22







Staff Report SAC 21-06

#### LETTERS RECEIVED

No letters received at the time of completion of this report.



96 East E.H. Crump Blvd. Memphis, TN 38106 (901) 947-7300 Bids@ShelbyElectric.net

July 30, 2021

Mr. Seth Thomas Municipal Planner Land Use and Development Services Division of Planning and Development 125 N. Main, Ste 477 Memphis, TN 38103

#### RE: Letter of Intent – Road Closure Michigan Street

Dear Mr. Thomas,

The intent of this project is to close Michigan St. between East EH Crump Blvd and East Virginia St. This portion of Michigan Street runs between two buildings, both of which are owned by Shelby Electric Company, Inc. Traffic often uses this street and cut-through to avoid the stop light at Crump and South Main. Traveling at excessive speeds, multiple accidents have occurred involving our employee's parked vehicles. There is a great deal of foot traffic by our employees and there are safety concerns as vehicle speed through Michigan Street. The professional consultant associated with this proposed road closure is Allen & Hoshall.

Sincerely,

and Rady Jett

James Rodney Leath President



## Memphis and Shelby County Office of Planning and Development CITY HALL 125 NORTH MAIN STREET, SUITE 476, MEMPHIS, TENNESSEE 38103-2084 (901) 363-6619

#### APPLICATION FOR RIGHT-OF-WAY VACATION/ STREET/ALLEY/CLOSURE APPROVAL

Date: 7 30 2021

Case #:

PLEASE TYPE OR PRINT

Name of/Street/Alley/ROW: Michigan Street		
Property Owner of Record: City of Memphis	Phone #: 901	1.636.6830
Mailing Address: 125 N. Main Street	City/State: Memphis, TN	Zip 38103
Property Owner E-Mail Address: _ CBryan @ Sh		
Applicant: Shelby Electric Co., Inc.	Phone # 901	.848.1545
Mailing Address: 96 E.H. Crump Blvd.	City/State: Memphis, TN	
Applicant E- Mail Address: RLCath @Shelbye		
Representative: Rodney Leath	Phone #: 901	.848.1545
Mailing Address: 96 E.H. Crump Blvd.	City/State: Memphis, TN	Zip 38106
Representative E-Mail Address: RLeath @shelby	electric net	
Engineer/Surveyor: Allen&Hoshall, Inc.	Phone # 901.	820.0820
Mailing Address: 1661 International Dr., #100	City/State: Memphis, TN	Zip 38120
Engineer/Surveyor E-Mail Address: jcaughman@alle	nhoshall.com	
Closure Street Address Location: Michigan Street be		ia Ave.
Inside of Memphis City Limits	Ves No	
Unincorporated Shelby County	Yes VNo	
<u>omneorpolated Sheroy County</u>		
<u>City of</u> Reserve Area	Yes VNo	

Proceeds to East Virginia Avenue Reason for Closure: Safety concerns with vehicles speeding through caersing **PRE-APPLICATION CONFERENCE** - Not more than six (6) months nor less than five (5) working days prior to filing an application, the applicant shall arrange for a mandatory pre-application conference with OPD.

Pre-Application Conference held on: 5/18/2021 with Seth Thomas

I (we) hereby make application for approval of the street/alley closure described above and on the accompanying materials and closure plat. I (we) accept responsibility for any errors or omissions which may result in the postponement of the application being reviewed by the Memphis & Shelby County Land Use Control Board at the next available hearing date. I (We), owner(s) of the above described property hereby authorize the filing of this application and the above named persons to act on my behalf.

Every property owner that both abuts the right-of-way to be closed and will be deeded a respective portion shall sign this application unless the signee above is a duly elected representative of a homeowners or property owners association that will be taking ownership of the vacated right of way. See Item H at the bottom of this application for further instructions and exceptions.

#### Types of Vacation (from Chapter 9.8 of the Unified Development Code)

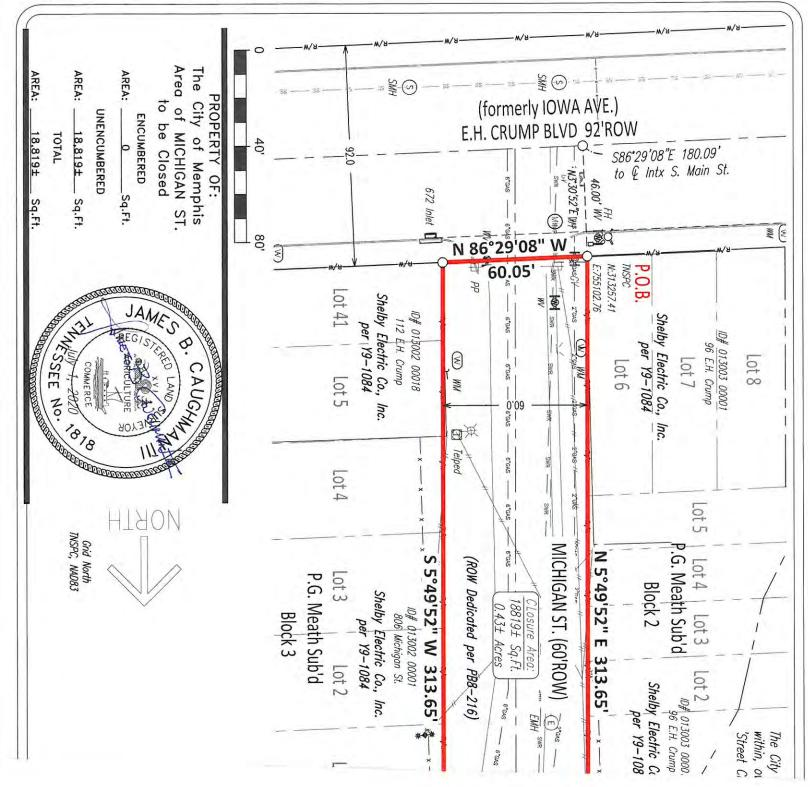
1. Conversions (public-to-private street conversions, pursuant to Section 5.2.18 of the UDC)

Note: street conversions entirely within approved subdivisions or planned developments shall be processed as revisions to the subdivision plat or planned development plat. Please refer to those appropriate applications.

- 2. Physical closures (street and alley closures that involve the physical closure of an existing street or alley)
- 3. Abandonment (divesture of abandoned or excess right-of-way, paper streets, paper alleys and easements)

**SIGN POSTING** – A sign or signs shall be erected on-site no more than 30 days or less than 10 days prior to the date of the Land Use Control Board hearing. See Sub-Section 9.3.4C of the UDC for further details on sign posting.





Tom Leatherwood, Shelby County Register of Deeds: Instr. # Y91084

T9 1084

#### WARRANTY DEED

THIS INDENTURE, made and entered into on this 30<sup>th</sup> Jay of December 1996 by and between MRS. MARIE EVANS KRAMER, THOMAS E. KRAMER, MRS. DONNA MARIE BROWMER and MRS. BETTY ANN SULLIVAN, party of the first part, and SHELBY ELECTRIC COMPANY, INC., a Tennessee corporation, party of the second part,

WITNESSETH: That for and in consideration of Ten Dollars (\$10.00), cash in hand paid, and other good and valuable considerations, the receipt of all of which is hereby acknowledged, the said party of the first part has bargained and sold and does hereby bargain, sell, convey and confirm unto the said party of the second part the following described real estate, situated and being in the County of Shelby, State of Tennessee:

> SEE EXHIBIT "A" ATTACHED HERETO AND INCORPORATED HEREIN BY REFERENCE.

The parties of the first part are the heirs at law and the named beneficiaries under the Last Will and Testament of Thomas Kramer, deceased, who died a resident of Shelby County, Tennessee on May 21, 1953.

TO HAVE AND TO HOLD the aforesaid real estate, together with all the appurtenances and hereditaments thereunto belonging or in any wise appertaining unto the said party of the second part, its heirs, successors and assigns in fee simple forever.

The said party of the first part does hereby convenant with the said party of the second part that it is lawfully seized in fee of the aforedescribed real estate; that it has a good right to sell and convey the same; that the same is unencumbered, except for easements of record, and that the title and quiet possession thereto it will warrant and forever defend against the lawful claims of all persons.

The word "party" as used herein shall mean "parties" if it refers to more than one person or entity, and pronouns shall be construed according to their proper gender and number according to the context hereof.

WITNESS the signature of the party of the first part the day and year first above written.

X Timo Marie Evans KRAMER THOMAS E. KRAMER mrs. DONNA MARIE BROMMER MRS. BETTY ANN SULLIVAN

STATE OF TENNESSEE, COUNTY OF SHELBY

Personally appeared before me, a Notary Public in and for said State and County, MRS. MARIE EVANS KRAMER, the within named bargainor, with whom I am personally acquainted (or proved to me on the basis of satisfactory evidence), and who acknowledged that she executed the within instrument for the purposes therein contained.

WITNESS my hand, at office, this 30d day of December Hotary Public My commission expires: My Commission Expires July 26, 1988

Tom Leatherwood, Shelby County Register of Deeds: Instr. # Y91084

#### EXHIBIT "A" LEGAL DESCRIPTION (KRAMER FAMILY PROPERTY)

Lots 1, 2, 4, 5, 6, 7, and 8, Block 2, P.G. Meath Subdivision which lots are more particularly described as follows:

Lot 1: Beginning at a point in the West line of Michigan Avanue 192 feet North of the North line of Iowa Avenue said point being the Northeast corner of Lot 2, Block 2, of P.C. Neath Subdivision which lot was conveyed to Themas Kramer by Warranty Deed in Book 1849, Page 434 in the Office of Register of Shelby County, Tennessee; then Westwardly along Kramer's North line 62 feet more or less to the center of Gayoso Bayou; thence Northeastwardly along said Bayou to the intersection of the center of the Bayou with the West line of Michigan Street; thence Southwardly along the West line of Michigan Street; thence Southwardly along the Seame property conveyed to Themas Kramer by Special Warranty Deed dated July 18, 1949 and recorded in Book 2399, Page 108 in the Register's Office of Shelby County, Tennessee.

v9 1084

Lot 2: Beginning at a stake in the West line of Michigan Street 169 feet Northwardly along said West line from its intersection with the North line of East Iowa Avenue, running thence Northwardly along the West line of Michigan Street 23 feet to a stake; thence Westwardly and parallel to East Iowa Avenue 62 feet to a point in the middle of Gayoso Bayou; thence Southwardly along the middle of the Gayoso Bayou; thence Southwardly along the middle of the Gayoso Bayou 23.6 feet to a point; thence Eastwardly and parallel to East Iowa Avenue 67.3 feet to the point of beginning; being a part of the same property conveyed to Thomas Kramer by Deed recorded in Book 1849, Page 434 in the Register's Office of Shelby County, Tennessee.

Lot 4: Beginning at a stake in the West line of Michigan Street 123 feet Northwardly along said West line from its intersection with the North line of East Towa Avenue, running thence Northwardly along the West line of Michigan Street 23 feet to a stake; thence Westwardly and parallel to East Towa Avenue 72.5 feet to a point in the middle Gayoso Bayou; thence Southwestwardly along the middle of Gayoso Bayou 25.9 feet to a point; thence Eastwardly and parallel to East Towa Avenue 84.5 feet to the point of beginning, being a part of the same property conveyed to Thomas Kramer in Deed recorded in Book 1849, Page 434 in the Register's Office of Shelby County, Tennessee.

Lot 5: Beginning at a point in the West line of Michigan Street 100 feet Northwardly from the North line of East Iowa Avenue, thence Northwardly along the West line of Michigan Street 23 feet to a point; thence Westwardly parallel to East Iowa Avenue 84.5 feet to a point in the middle of Gayoso Bayou, said point being the Northeast corner of Lot 5 in Block 1 of said Subdivision; thence Southwestwardly along the middle line of said Bayou and the East line of said Lot 5 in Block 1, 25.9 feet to the Southeast corner of said Lot 5 in Block 1; thence Eastwardly 96.5 feet (more or less) to the point of beginning, being the same property conveyed to Thomas Kramer by Deed recorded in Book 1943, Page 490 in the Register's office of Shelby County, Tennessee.

Lot 6: Beginning at a stake at the intersection of the West line of Michigan Street with the North line of East Iowa Avenue, running thence Westwardly along the North line of East Iowa 26.6 feet to a point; thence Northwardly and parallel to Michigan Street 100 feet to a point in the South line of Lot 5 of said P.G. Meath Estate; thence Eastwardly

T9 1084

4

thence Westwardly with said North line 148 feet to the point of beginning, being the same property conveyed to Thomas Kramer by Deed of Record at Book 1151, Page 556 in the Register's Office of Shelby County, Tennessee.

Lot 5 in Block 4 of the P.G. Meath Subdivision which Lot is more particularly described as follows:

. . .

Beginning at a point in the North line of East Iowa Avenue 355 feet Eastwardly along said North line from its intersection with the East line of Michigan Street; running thence Eastwardly along the North line of East Iowa Avenue 57.5 feet to an iron stake; thence Northwardly and parallel to Michigan Street 150 feet to an iron stake in the South line of 20 foot alley; thence Westwardly along the South line of said alley 57.5 feet to an iron stake; thence Southwardly 150 feet to the point of beginning, being a part of the same property conveyed to Thomas Kramer by Deed recorded in Book 1849, Page 434 in the Register's Office of Shelby County, Tennessee.

In addition to the above described property, there is also conveyed hereby all interest in the alleys shown on the plat of P.G. Meath Subdivision, adjacent to the above described property.

Excluded from this conveyance is any property previously conveyed to or taken by governmental authority for the widening of E.H. Crump Blvd., formerly known as East Iowa Avenue.

19108

STATE TAX <u>672.00</u> REGISTER'S FEE <u>.50</u> RECORDING FEE <u>15.00</u> Jm 2 12 53 PM '01<sup>6</sup>3 250

- PALAS ALEMESTER

Tom Leatherwood, Shelby County Register of Deeds: Instr #FR7981

**WARRANTY DEED** 

This Instrument Prepared byst J. Terry Pitts, Attorney, 65 Germantown Course Suite 100, Cordova

'IHIS INDENTURE, made and entered into this 6th day of February \_\_\_\_\_, 19 \_\_\_\_\_96 by and between

#### DARRYL L. HAWKINS, party

Retu

of the second part.

of the first part, and

38018

WITNESSETH: That for and in consideration of Ten Dollars (\$10.00), cash in hand paid, and other good and valuable considerations, the receipt of all of which is hereby acknowledged, the said part Y\_\_\_\_\_ of the first part ha sold and sold and hereby bargain, sell, convey and confirm unto the said part y of the second part of the following described do es real estate, situated and being in \_\_\_\_\_ Memphis\_\_\_\_ \_ the County of \_\_\_\_ Shelby \_, State of Tennessee.

MICHAEL E. JONES, and wife, Nancy K. Jones

SEE EXHIBIT "A" ATTACHED HERETO AND MADE A PART HEREOF.

Being the same property conveyed to the grantor herein by Warranty Deed of record by Instrument No. DS 4096, said Register's Office of Shelby County, Tennessee.

TO HAVE AND TO HOLD The aforesaid real estate, together with all the appurtenances and hereditaments thereunto belonging or in any wise appertaining unto the said part Y of the second part, his heirs and assigns in fee simple forever.

And the said part y of the first part do es hereby covenant with the said party of the second part that he is lawfully seized in fee of the aforedescribed real estate: that \_\_he\_has\_\_ a good right to sell and convey the same: that the same is unencumbered except for 1996 city and county taxes, not yet due and payable;

And that the title and quiet possession thereto \_\_he\_ will warrant and forever defend against the lawful claims of all persons.

WITNESS THE SIGNATURE \_\_\_\_ of the said part \_Y\_\_ of the first part of the day and year first above written.

DARRYL L. HAWKINS

00003C

Notary Public

#### STATE OF TENNESSEE, COUNTY OF SHELBY

Before me, the undersigned Notary Public in and for the County and State aforesaid, personally appeared DARRYL L. HAWKINS

with whom I an personally acquainted (or proved to me on the basis of satisfactory evidence), and who, upon oath, acknowledged to be the person within named and that \_ he executed the foregoing instrument for the purpose therein contained.

February

Withess my hand and seal, this 6th day of 1 .

STATE OF TENNESSEE, COUNTY OF SHELBY

I, or we, hereby swear or affirm that to the best of affiants knowledge, information, and belief, the actual consideration for this transfer or value of the property transferred, whichever is greater is,  $\frac{50,000.00}{2}$ , which amount is equal to or greater than the amount which the property transferred would command at a fair and voluntary sale.

AAA

Parcel

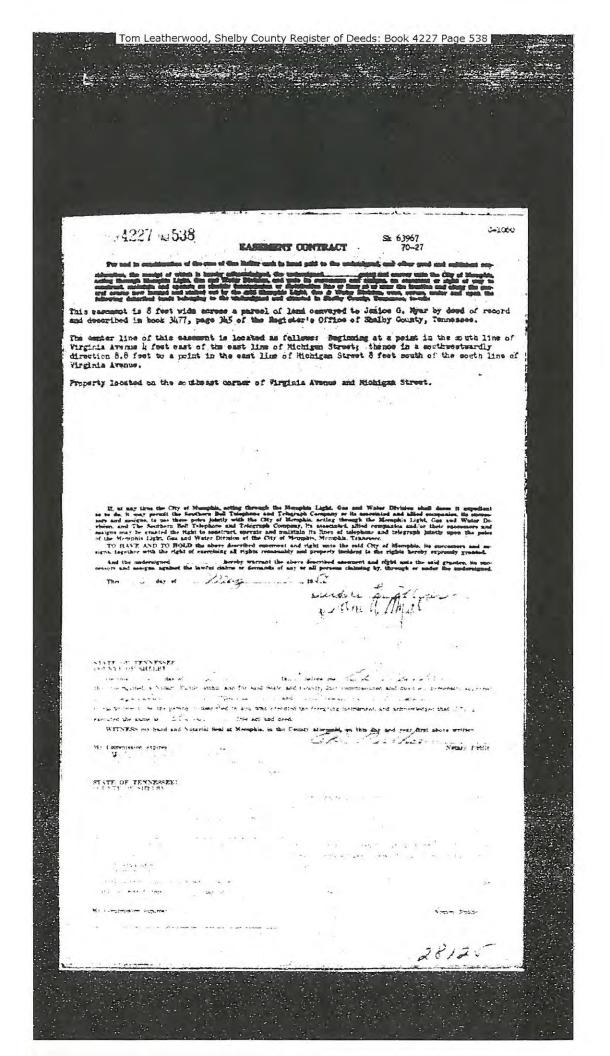
The following information is not a part of this Deed.

My commission expires 25

Property Address 810 South Main, Memphis, TN 38103 012 076 Ward District.

Mail Tax Bill to PROPERTY OWNER: MICHAEL E. JONES AT. 6881 Water Point Cove Memphis, TN. 38141 170913 MI\_

100	~	0026
MI	6	0020





Shelby Electric Co. Inc. PO Box 157 Memphis, TN 38101

Michael E. & Nancy K. Jones 1624 Imboden Cove Nesbit, MS 38651 Shelby Electric Co. Inc. PO Box 157 Memphis, TN 38101 Shelby Electric Co. Inc. PO Box 157 Memphis, TN 38101



5160<sup>®</sup>

Shelby Electric Co. Inc. PO Box 157 Memphis, TN 38101

Michael E. & Nancy K. Jones 1624 Imboden Cove Nesbit, MS 38651 Shelby Electric Co. Inc. PO Box 157 Memphis, TN 38101 Shelby Electric Co. Inc. PO Box 157 Memphis, TN 38101

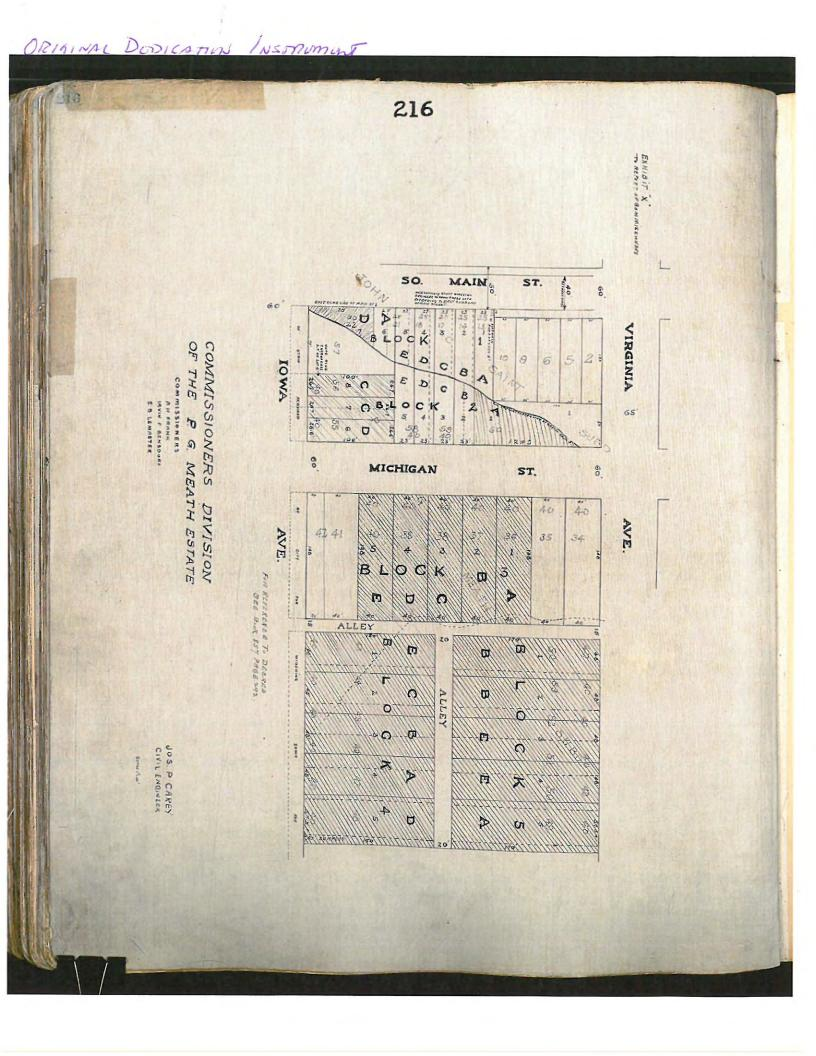
ł

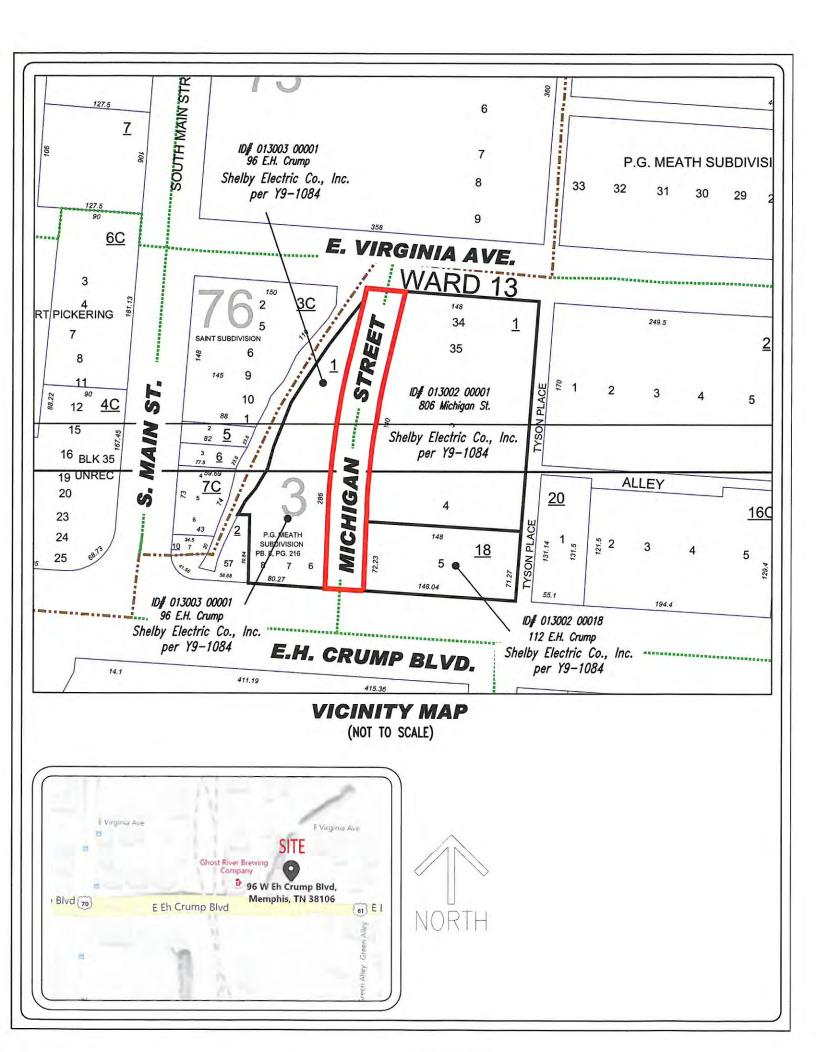
Shelby Electric Co. Inc. PO Box 157 Memphis, TN 38101

Michael E. & Nancy K. Jones 1624 Imboden Cove Nesbit, MS 38651 Shelby Electric Co. Inc. PO Box 157 Memphis, TN 38101 Shelby Electric Co. Inc. PO Box 157 Memphis, TN 38101 Shelby Electric Co. Inc. PO Box 157 Memphis, TN 38101

Michael E. & Nancy K. Jones 1624 Imboden Cove Nesbit, MS 38651 Shelby Electric Co. Inc. PO Box 157 Memphis, TN 38101

Shelby Electric Co. Inc. PO Box 157 Memphis, TN 38101





#### STREET CLOSURE OF

#### **MICHIGAN STREET**

#### BETWEEN E.H. CRUMP BOULEVARD AND EAST VIRGINIA AVENUE

Being all that portion of Michigan Street location north of E.H. Crump Boulevard (formerly Iowa Avenue) and south of East Virginia Avenue as shown on the 'Commissioners Division of the P.G. Meath Estate' as recorded in Plat Book 8, Page 216 at the Shelby County Register's Office, City of Memphis, State of Tennessee being more particularly described by metes and bounds as follows:

Commencing at the centerline intersection of E.H. Crump Boulevard (92'ROW) and South Main Street (60'ROW); thence with a portion of the centerline of said E.H. Crump Boulevard, South 86°29'08" East a distance of 180.09' to a point; thence departing from and perpendicular to said centerline, North 03°30'52" East a distance of 46.00' to the intersection of the north right of way line of said E.H. Crump Boulevard with the west right of way line of Michigan Street (60'ROW) and being the **TRUE POINT OF BEGINNING** (TNSPC N:313257.41, E:755102.76); thence with said west right of way line of Michigan Street, North 05°49'52" East a distance of 313.65' to the intersection with the south right of way line of East Virginia Avenue (65'ROW); thence departing from said west right of way line with the easterly prolongation of said south right of way line, South 86°29'08" East a distance of 60.05' to the intersection with the east right of way line with said east right of way line of Michigan Street; thence departing from said south right of way line with said east right of way line of Michigan Street, South 05°49'52" West a distance of 313.65' to the intersection with the intersection with said east right of way line of Michigan Street; thence departing from said south right of way line with said east right of way line of Said Michigan Street; thence departing from said south right of way line with said east right of way line of Michigan Street, South 05°49'52" West a distance of 313.65' to the intersection with said north right of way line of E.H. Crump Boulevard; thence with the westerly prolongation of said north right of way line, North 86°29'08" West a distance of 60.05' to said **TRUE POINT OF BEGINNING**.

Said described portion of Michigan Street containing 18,819 square feet or 0.43 acres, more or less.

www.develop901.com



# PD 21-15 Broad Ave. Plaza P.D.

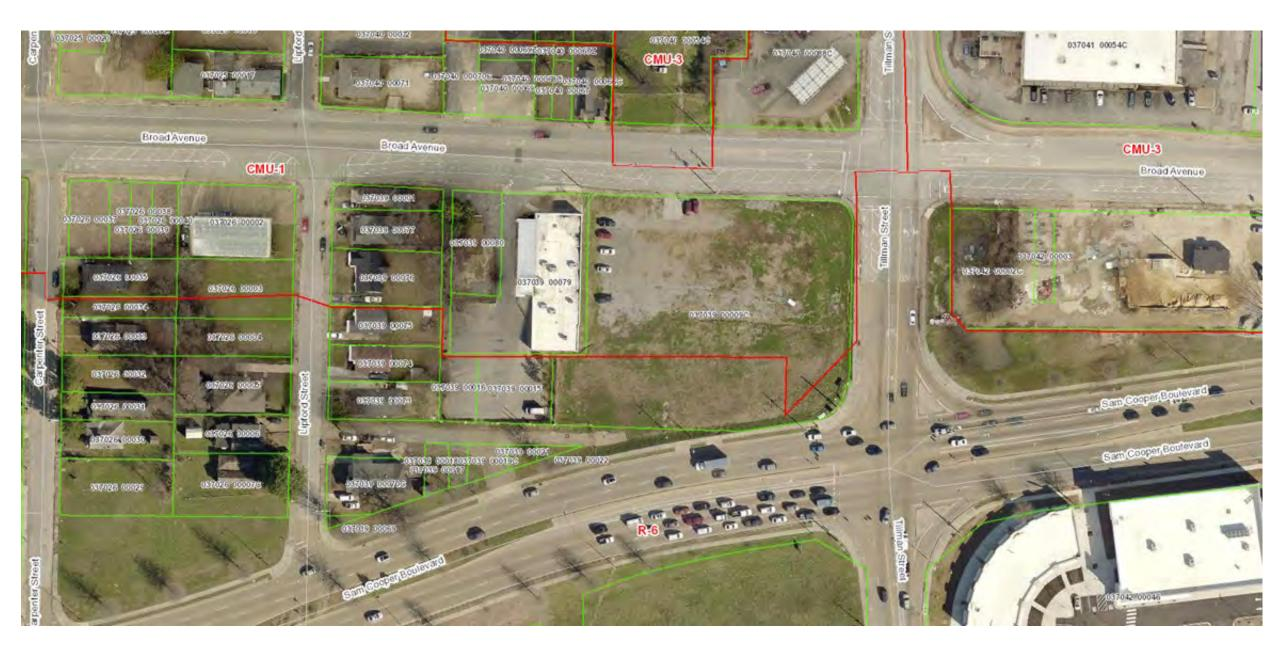
# 3 August 2021

## **Contact Us:**

125 N. Main Street, Ste. 468 Memphis, TN 38103 901.636.6619



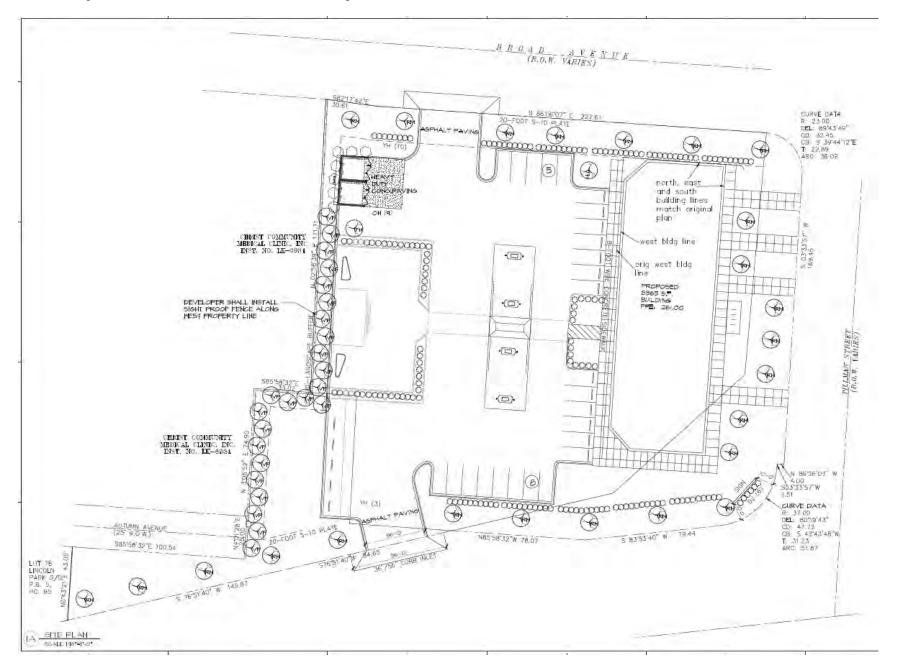
LOCATION:	2977 Broad Avenue			
COUNCIL DISTRICT:	District 5 and Super District 9			
OWNER:	MVS Real Estate Mid Town, LLC			
APPLICANT:	Spire Enterprises			
<b>REPRESENTATIVE:</b>	John Behnke			
REQUEST:	Special use permit for a planned commercial development			
AREA:	1.6 acres			
<b>EXISTING ZONING:</b>	Residential – 6 and Commercial Mixed Use – 1			
STREET FRONTAGE:	Tillman Street	(Minor Arterial)	169 linear feet	
	Sam Cooper Boulevard	(Minor Arterial)	388 curvilinear feet	
	Broad Avenue	(Major Collector)	258 linear feet	



## LAND USE MAP

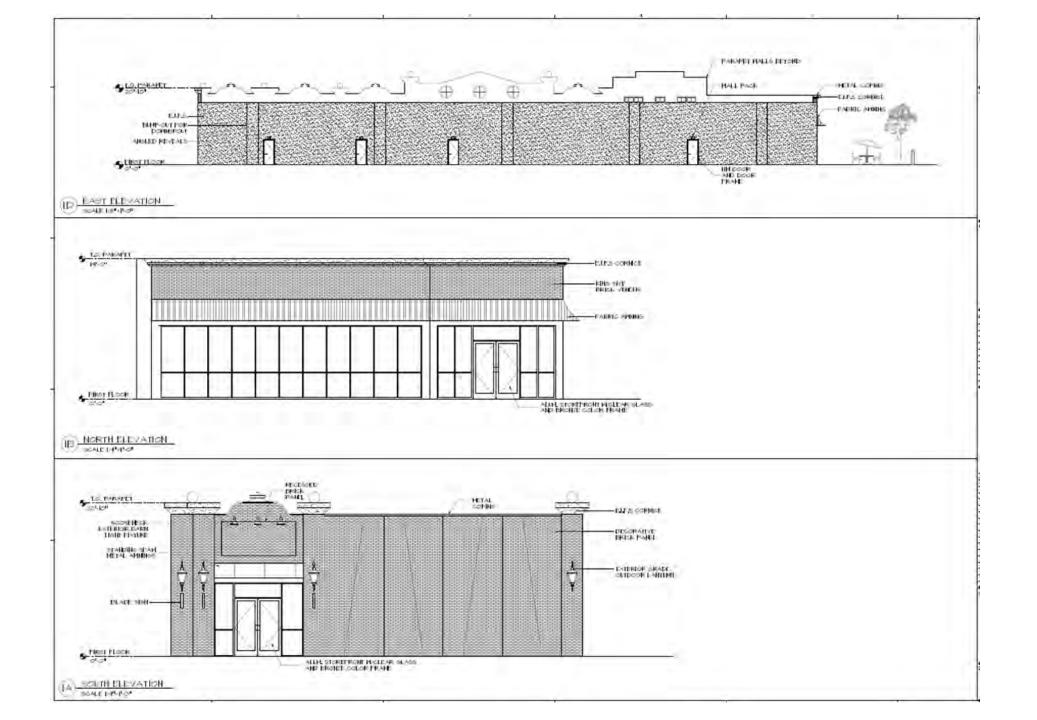


Conceptual Site Plan reviewed by LUCB

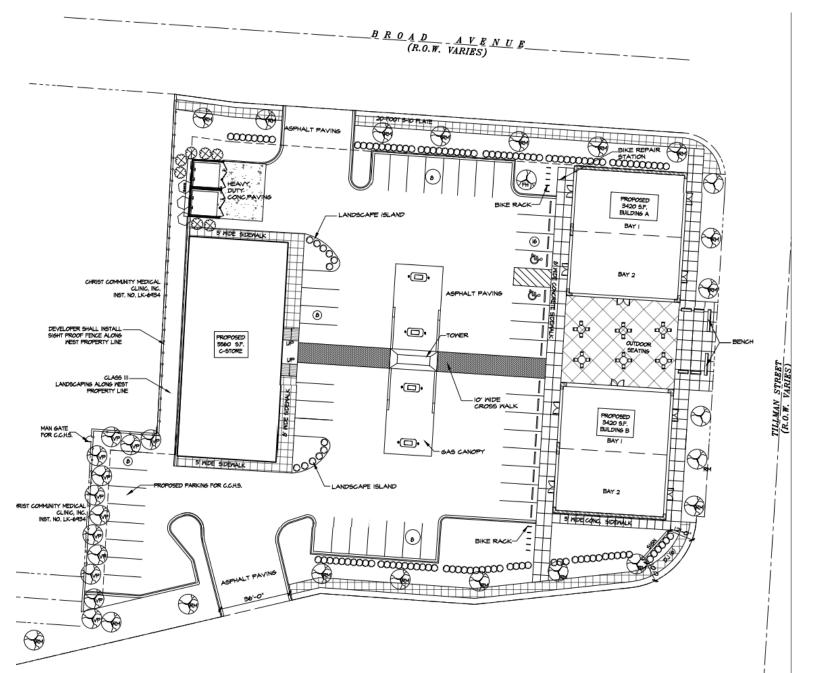


## Elevations reviewed by LUCB

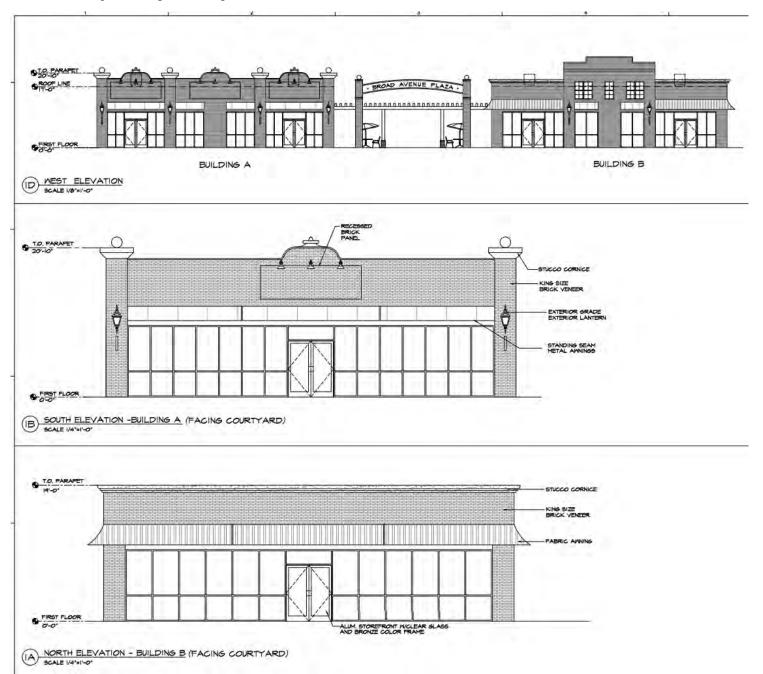




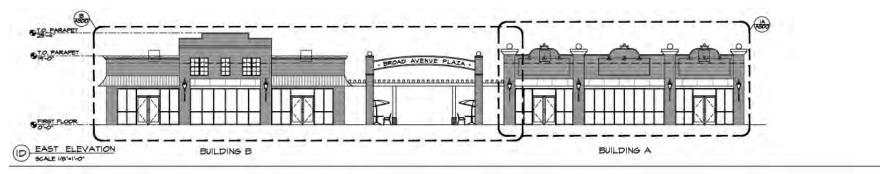
## Revised plans for City Council

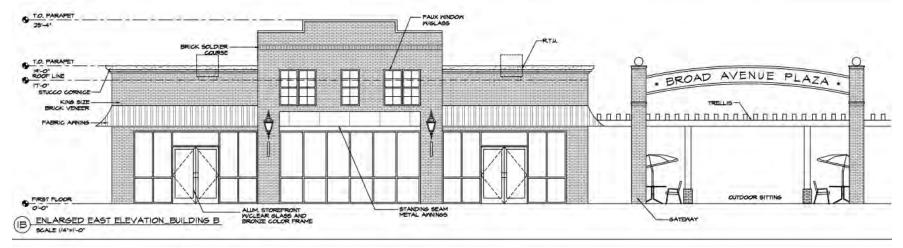


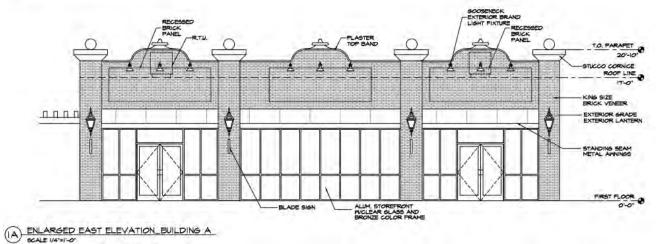
## Revised plans for City Council



## Revised plans for City Council









Municipality	Population (2018)	Gas stations	Gas stations per 10,000 people	Vehicles per household average
Memphis	650,618	369	6	1.50
Nashville	660,062	257	4	1.69
Knoxville	185,429	120	6	1.56
Bartlett	59,315	18	3	2.16
Collierville	50,616	13	3	2.16
Germantown	39,099	7	2	2.12
Lakeland	12,617	4	3	2.23
Arlington	11,689	5	4	2.40
Millington	10,685	9	8	1.79
United States	327,200,000	122,000	4	1.79

# CONCLUSIONS (pt. 1)

Spire Enterprises has requested a special use permit for a planned commercial development with gas pumps.

The site is split-zoned between Residential – 6 (R-6) and Commercial Mixed Use – 1 (CMU-1). The south third, along Sam Cooper, is zoned R-6, whereas the northern two thirds, along Broad, are zoned CMU-1. The site is also partially overlaid with a 2015 planned development that ties the land, including some residentially-zoned sections, to CMU-1 zoning. No outline or final plan was ever recorded, and that approval is set to expire in December 2021. The present request concerns a greater area than the 2015 approval. For this reason, it is considered a new planned development, rather than an amendment.

In February 2021, the Memphis City Council and Shelby County Board of Commissioners approved a zoning text amendment that restricted gas pumps in the CMU-1 district. Today, no gas pumps are permitted by right in the CMU-1 district; any proposed gas pumps in that district require legislative approval.

The purpose of this zoning text amendment was: 1) to bring the CMU-1 district's permitted uses closer in line with its intent as a neighborhood-oriented zone in which "auto-oriented uses are not appropriate;" and 2) to address Memphis's high rate of gas stations per capita as compared to other Shelby County municipalities and other sister cities. In addition, there is presently a City-wide moratorium on new gas pumps to allow the Council time to study this latter matter.

# **CONCLUSIONS (pt. 2)**

The subject site is less than 30 feet from single-family houses within a single-family residential zoning district to its west. It also adjacent to an existing convenience store with gas sales on the north side of Broad. Additionally, it is catercorner to a retail center emphasizing community economic development owned by the public nonprofit Economic Development Growth Engine to the southeast. On the south side of Sam Cooper is the newly-built Collage Dance Collective ballet house. Contemporary commercial development includes the nearby Hampline Brewery, opened in early 2021.

The just-completed Hampline, part of the City's signature bicycle corridor, wraps around the site's Broad and Tillman frontages. Increased traffic associated with gas sales may jeopardize bicyclist safety.

Given recent policy changes regarding gas sales in the CMU-1 district, the site's adjacency to both single-family houses and existing gas pumps, the character of recent development activity in the area, and the site's location on the Hampline, staff finds that an up-zoning for the purpose of permitting gas sales does not meet the approval criteria.

Staff has recommended certain changes to the site design, if approved, to orient the development towards Tillman and the public domain. As proposed by the applicant, principal entrances face backward into the parking area, while a blank back wall with utilities and service doors fronts Tillman.

#### RECOMMENDATIONS

Staff recommends *rejection*.

Land Use Control Board recommends *approval with conditions*.

# **BROAD AVENUE PLAZA**

SAM COOPER BLVD /TILLMAN ST/BOARD AVENUE MEMPHIS, TN

#### September 07,2021

Prepared by Design Group LLC

Architect Neeraj Kumar

901-603-8765

nkumar@designgroupmemphis.com

www.designgroupmemphis.com



#### Design Group Architects Architect Neerai Kumar

#### **SITE PLAN**

#### PD 21-015

#### Average Daily Traffic Counts Sam Cooper & Tillman = 43,267

E-W Street - Sam Coop N-S Street - Tiliman St	er Blyd			c	ount date:		PM 1/28/2018 1/29/2018					Counted by Weather: S	r: Dandridge & unny	Holmes					
TIME	FROME	AST ON Sa	n Cooper	Bivd (WB)	FROM WEST ON Sam Cooper			Bivd (EB)	EAST/WEST	FROM NORTH ON TIIman St (SB)			St (SB)	FRO	I SOUTH O	N Tilman S	St (NB)	NORTH/SOUTH	GRAND
	Left	Thru	Right	SUBTOTAL	Let	Thru	Right	SUBTOTAL	TOTAL	Left	Thru	Right	SUBTOTAL	Left	Thru	Right	SUBTOTAL	TOTAL	TOTAL
6:30 AM 6:45 AM	65	385	.73	523	1	150	3	154	677	25	18	4	47	2	16	21	39	86	763
6:45 AM 7:00 AM	72	415	82	569	4	204	3	211	780	32	23	7	62	2	9	25	36	98	878
7:00 AM 7:15 AM	70	509	50	629	1	237	11	249	878	20	22	7	49	11	15	25	51	100	978
7:15 AM 7:30 AM	76	523	45	644	4	305	12	321	965	29	20	5	54	7	18	40	65	119	1084
Hour Total	283	1632	250	2365	10	896	29	935	3300	105	83	23	212	22	58	111	191	403	3703
7:30 AM 7:45 AM	99	681	51	831	2	349	6	357	1188	20	22	15	57	15	23	44	82	139	1327
7:45 AM 8:00 AM	103	697	58	856	3	390	11	404	1262	17	27	13	57	5	22	48	75	132	1394
8:00 AM 8:15 AM	93	684	47	824	5	366	8	379	1203	20	22	12	54	10	27	51	88	142	1345
8:15 AM 8:30 AM	84	651	50	785	3	308	13	324	1109	14	24	10	48	9	27	38	74	122	1231
Hour Total	379	2713	206	3298	13	1413	38	1464	4762	71	95	50	216	39	99	181	319	535	5291
8:30 AM 8:45 AM	100	480	48	628	5	290	9	304	932	21	19	5	45	6	33	23	62	107	1039
8:45 AM 9:00 AM	94	492	52	638	11	312	15	338	976	21	33	16	70	14	22	44	80	150	1126
9:00 AM 9:15 AM	77	439	47	563	9	224	10	243	806	23	27	12	62	8	9	9	26	85	894
9:15 AM 9:30 AM	66	359	30	455	6	201	5	212	667	17	28	11	55	11	15	32	58	114	761
Hour Total	337	1770	177	2284	31	1027	39	1097	3381	82	107	44	233	39	79	108	225	459	3840
9:30 AM 9:45 AM	55	360	22	437	10	222	7	239	676	12	21	9	42	15	19	38	72	114	790
9:45 AM 10:00 AM	47	333	20	400	4	233	6	243	543	9	16	11	36	3	27	22	52	85	731
10:00 AM 10:15 AM	39	323	17	379	10	244	4	258	637	24	18	14	56	7	21	18	46	102	739
10:15 AM 10:30 AM	26	242	12	280	9	236	6	251	531	20	12	9	41	3	26	12	41	82	613
Hour Total	167	1258	71	1496	33	935	23	991	2487	65	67	43	175	28	93	90	211	385	2873
10:30 AM 10:45 AM	24	213	12	249	5	215	7	227	476	15	46	10	71	2	28	27	57	128	604
10:45 AM 11:00 AM	22	183	11	216	4	203	5	212	428	9	80	10	99	4	21	21	46	145	573
11:00 AM 11:15 AM	29	253	17	299	3	212	4	216	515	18	10	8	36	3	15	20	38	74	589
11:15 AM 11:30 AM	31	228	23	282	6	221	3	230	512	14	12	12	38	6	20	16	42	80	592
Hour Total	106	877	63	1046	18	851	16	685	1931	56	148	40	244	15	84	84	183	427	2355
11:30 AM 11:45 AM	42	205	16	263	4	198	2	204	467	33	30	9	72	8	22	16	46	115	585
11:45 AM 12:00 PM	37	201	23	261	5	197	3	205	466	29	28	12	69	6	23	18	47	116	582
12:00 PM 12:15 PM	33	200	25	258	6	195	4	205	463	25	24	8	57	4	24	19	47	104	567
12:15 PM 12:30 PM	29	198	26	253	7	187	6	200	453	22	25	4	51	5	25	21	51	102	555
Hour Total	141	804	90	1035	22	777	15	814	1849	109	107	33	249	23	94	74	191	440	2289

E-W Street - N-S Street - 1		er Blvd			o	ount date: 1		<u>PM</u> 11/28/2018 11/29/2018					Counted by Weather: S	: Dandridge & unny	Holmes					
TIM	E	FROME	AST ON San	n Cooper I	Bivd (WB)	FROM	WEST ON Sa	m Cooper B	ivd (EB)	EAST/WEST	FROM NORTH ON TIlman St (SB)				FRO	M SOUTH O	N Tilman :	st (NB)	NORTHISOUTH	GRAND
100	1000	Left	Thru		SUBTOTAL	Left.	Thru	Right	SUBTOTAL	TOTAL	Left	Thru	Right	SUBTOTAL	Lett	Thru	Right	SUBTOTAL	TOTAL	TOTAL
12:30 PM		25	196	27	248	8	179	8	195	443	19	26	0	45	6	26	23	55	100	54
12:45 PM	1:00 PM	41	239	32	312	4	235	6	245	557	22	27	7	55	5	39	26	70	126	61
1:00 PM	1:15 PM	36	273	25	334	8	259	9	276	610	13	21	5	39	4	44	40	88	127	73
1:15 PM	1:30 PM	40	255	36	341	11	241	15	267	608	25	26	9	60	15	49	44	108	168	7
Iour Total		142	973	120	1235	31	914	38	983	2218	79	100	21	200	30	158	133	321	521	273
1:30 PM	1:45 PM	52	238	46	336	8	310	16	334	670	30	29	6	65	9	39	44	92	157	8
1:45 PM	2:00 PM	34	226	46	306	11	298	7	316	622	56	52	5	113	11	59	58	128	241	88
2:00 PM	2:15 PM	31	204	30	265	12	252	5	269	534	23	23	8	54	6	26	32	64	118	65
	2:30 PM	27	246	22	295	5	301	17	323	618	33	32	4	69	13	27	45	85	154	7
Iour Total		144	914	144	1202	36	1161	45	1242	2444	142	136	23	301	39	151	179	369	670	31
2:30 PM	2:45 PM	42	282	24	345	12	325	10	347	695	51	32	7	90	24	30	53	107	197	8
2:45 PM	3:00 PM	37	293	25	356	21	287	14	322	678	45	13	4	62	15	47	66	128	190	8
3:00 PM	3:15 PM	32	270	42	344	15	262	6	283	627	34	37	4	75	5	39	49	93	168	75
	3:30 PM	27	268	34	329	7	240	14	261	590	37	45	6	88	22	38	53	113	201	7
Hour Total	1 1 1	138	1113	126	1377	55	1114	44	1213	2590	167	127	21	315	66	154	221	441	756	33
3:30 PM	3:45 PM	40	350	26	416	8	487	9	504	920	61	42	7	.110	14	49	74	137	247	11
3:45 PM	4:00 PM	40	317	50	407	3	482	10	495	902	72	38	6	116	15	54	79	148	264	11
4:00 PM	4:15 PM	36	323	32	391	9	542	5	556	947	50	38	2	90	4	48	97	149	239	11
4:15 PM	4:30 PM	42	326	33	401	13	438	10	461	862	57	37	5	99	10	46	82	138	237	109
Iour Total		155	1316	141	1615	33	1949	34	2016	3631	240	155	20	415	43	197	332	572	987	45
4:30 PM	4:45 PM	46	366	36	448	15	449	13	477	925	61	42	6	109	12	47	71	130	239	11
4:45 PM	5:00 PM	19	305	34	358	17	515	12	544	902	70	57	9	136	9	50	78	137	273	11
5:00 PM	5:15 PM	33	264	36	333	11	524	13	548	881	76	48	6	130	10	58	75	143	273	11
5:15 PM	5:30 PM	23	329	33	385	3	556	10	569	954	99	43	0	142	19	42	149	210	352	13
Iour Total		121	1254	139	1524	46	2044	48	2138	3662	305	190	21	517	50	197	373	620	1137	47
5:30 PM	5:45 PM	22	345	36	403	15	577	8	600	1003	92	47	0	139	16	46	160	222	361	13
5:45 PM	6:00 PM	32	358	42	432	7	377	9	393	825	53	-36	2	91	15	41	51	107	198	10
6:00 PM	6:15 PM	29	345	39	413	9	363	0	372	785	58	42	1	101	12	37	48	97	198	91
6:15 PM	6:30 PM	26	332	36	394	7	333	2	342	735	55	40	1	96	10	35	44	89	185	9
Hour Total	1	109	1380	153	1642	38	1650	19	1707	3349	258	165	4	427	53	159	303	515	942	42
2 Hour Tota	i i	2225	16214	1680	20119	366	14731	365	15485	35504	1601	1480	343	3504	447	1523	2159	4159	7663	432

#### Average Daily Traffic Counts Broad Avenue & Tillman = 8599

#### INTERVAL COUNT SUMMARY Memphis, Tennessee

E-W Street - N-S Street - '	Broad Ave Tiliman St				c	count date:	2/10/2014 2/11/2014	Counted by, Eulis & Sangeter Wesither: Cold												
TIM	E		ROM EAST				FROM WEST			EAST/WEST	FROM NORTH ON Tillman St.					ROM SOUTH		NORTH/SOUTH		
		Lett	Thru	Right	SUBTOTAL	Let	Thru	Right	SUBTOTAL	TOTAL	Let	Thru	Right	SUBTOTAL	Left	Thru	Right	SUBTOTAL	TOTAL	TOTAL
	6:45 AM	2	2	0	4	0	1	4	5	9	1	40	6	46	15	31	2	48	94	103
	7:00 AM	4	5	2	11	1	5	4	10	21	0	43	3	46	49	50	4	103	149	171
	7:15 AM		2		2	2	2	11	15		3	48	1 3	53	40	58		105	158	17
	7:30 AM	3	3	1	1	-	2				0		-							
Hour Total		9	12	3	24	4	10	31	45		4	182	10	196	137	198	23	358	554	62
7:30 AM	7:45 AM	2	5	2	9	2	- 4	13			0	57	2	59	31	61	11	103	162	19
7:45 AM	8:00 AM	8	7	0	15	4	7	14	25	40	2	70	5	77	29	64	18		188	22
8:00 AM	8:15 AM	6	9	0	15	5	10	12	27	42	1	63	4	68	25	66	15	106	174	21
8:15 AM	8:30 AM	5	6	3	14	6	5	9	20	34	4	50	1	55	22	70	13	105	160	15
Hour Total		21	27	5	53	17	26	48	91	144	7	240	12	259	107	261	57	425	684	8
8:30 AM	8:45 AM	4	5	2	11	4	3	7	14	25	3	46	3	52	21	74	10	105	157	- 11
8:45 AM	9:00 AM	4	9	0	13	3	2	5	10	23		41	3	45	19	71		98	143	18
9:00 AM	9:15 AM	12	7	6	25	2	4	6	12	37	0	-32	2	34	12	63		81	115	18
9:15 AM	9:30 AM	3	6	2	11	2	5	10	17	28	0	32		33	20	60		86	119	14
Hour Total		23	27	10	60	11	14	28	53	113	4	151	9	164	72	268	30	370	534	64
9:30 AM	9:45 AM	8	6	2	16	3	3	8	14	30	1	39	10	50	22	57	5	84	134	16
9:45 AM		5	5	3	13	4	2	6	12		3	35	2	40	25	54	- 4	83	123	14
10:00 AM	10:15 AM	7	11	4	22	4	5	6	15		2	33	5	40	22	51		78	118	15
10:15 AM		6	10	3	19	4	4	5	13		0	40	1.0.0	41	20	55		81	122	15
Hour Total		26	32	12	70	15	14	25	54	124	6	147	16	171	89	217	20	326	497	62
10:30 AM	10:45 AM	7	11	4	22	11	5	8	24	46	0	44	2	46	18	50	5	73	119	11
10:45 AM	11:00 AM	5	10	3	18	3	9	11	23		1	29	3	33	16	52		73	106	14
11:00 AM		6	11	5	22	3	8	18	29	51	3	41	3	47	19	49		76	123	17
11:15 AM	11:30 AM	6	10	6	22	4	8	20	32	54	1	37		41	21	45	10	77	118	1
Iour Total		24	42	18		21	30	57			5	151	11	167	74	197	28		466	65
11:30 AM	11:45 AM			4	20		3	22			1	34		37	20	50		74	111	1
11:45 AM		8	10	2	20	7		25				36		47	22	54		81	128	1
12:00 PM		6	12	3	21	6		22			-	42		54	24	63		93	147	2
12:15 PM		10	10		24			27	39	63		39		49	19	57		84	133	11
Hour Total	ta.vo/ PN	32	40	13	85	27	16	96				151	25		85	224	23		519	7

#### INTERVAL COUNT SUMMARY E-W Street - Broad Ave N-S Street - Tiliman St Count date: 2/10/2014 2/11/2014 2/11/2014 2/13/2014 Counted by: Eulis & Sangster Weather Cold TIME Right SUBTOTAL ON Tiliman St Right SUBTOTAL Right SUBTOTAL Leff M NO 141 TOTAL Righ Left Loft TOTA TOTA 12:30 PM 12:45 PM 12:45 PM 1:00 PM 1:00 PM 1:15 PM 1:15 PM 1:30 PM 50 56 32 38 35 187 205 189 128 115 PM 13.0 PM Hour Total 13.0 PM 13.0 PM 14.6 PM 14.0 PM 20.0 PM 2.0 PM 215 PM 2.0 PM 215 PM 2.0 PM 24.8 PM 2.0 PM 24.8 PM 2.0 PM 24.8 PM 3.00 PM 316 PM 3.00 PM 316 PM 3.0 PM 24.5 PM 3.0 PM 24.5 PM 3.0 PM 415 PM 4.00 PM 415 PM 4.00 PM 415 PM 125 135 45 112 120 114 125 133 53 54 57 4 20 492 157 153 137 32 26 23 241 239 238 4:30 PM 4:30 PM Hour Total 4:30 PM 4:45 PM 4:45 PM 5:00 PM 5:00 PM 5:15 PM 5:15 PM 5:30 PM Hour Total 5:30 PM 5:45 PM 6:00 PM 6:15 PM 6:15 PM 6:30 PM Hour Total 54 107 380 590 286 304 195 196 201 28 33 39 86 88 14 10 55 112 113 190 134 215 30 26 23 68 54 48 44 40 32 40 212 357 12 Hour Total 342 472 183 997 242 339 908 1489 2485 104 2075 185 2364 900 2450 399 3749 6113 8599 Page 2 of 2 broad Ave at Tiltmer St Feb 10/2014



**WEST ELEVATION** 

### **Elevations**

Design Group Architects Architect Neerai Kumar



#### EAST ELEVATION



## **Elevations**

Design Group Architects Architect Neerai Kumar




# BROADAVENUEPLAZA

#### Target Business Categories – Retail Tenant Mix

Arts & Culture Coffee Shop Cafe' Local Restaurant/Cuisine Smoothies Bakery Nutrition Bike Sales/Repair Running/Exercise Karate/Martial Arts Yoga Nail Salon Book Store Gift Shop Floral Massage Therapist Hair Salon/Barber



EAST ELEVATION



**NORTH ELEVATION** 

## **C-STORE ELEVATIONS**

# Design Group Architects

Architect Neerai Kumar



**WEST ELEVATION** 

### **CANOPY ELEVATIONS**

# **Design Group Architects**

Architect Neerai Kumar

#### PD 21-015

#### ECONOMIC Impact

#### Broad Avenue Plaza

Source	Revenue
New Jobs Employment 13 new employees x \$16 hr x 40 hrs x 50 weeks	\$416,000
Construction Labor Employment 100% of labor is drawn from the metro-Memphis area. Estimated cost of construction \$4,200,000 x 30% labor	\$1,260,000
Tennessee Fuel Sales Tax Estimated fuel sales of 125,000 gal. mo. X 12 x 27.4 cents per gal. = \$411,000 Tennessee cities and counties receive 10.2 cents per gal.	\$153,000
Inside Sales 9.25% Tennessee sales tax x estm. Gross sales = 1.32MM	\$120,000
Personalty Tax Basis of \$500,000 City \$5175 / County \$4070	\$9,245
Property Tax Estimated appraised value – land & improvements \$5,800,000 / 100 = basis 58000 City millage rate 3.45 = \$80,040 County millage rate 2.713049 = \$62,943	\$143,000
TOTAL Estimated Economic Impact	\$2,101,000

PD 21-015

# Questions

